APPLICATIONS:



DEPARTMENT OF CITY PLANNING APPLICATION

THIS BOX FOR CITY PLANNING STAFF USE ONLY

Case Number		
Env. Case Number		
Application Type		
Case Filed With (Print Nan	ne)	Date Filed
Application includes letter requ	uesting:	
□ Waived hearing	Concurrent hearing Related Case Number	☐ Hearing not be scheduled on a specific date (e.g. vacation hold)

Provide all information requested. Missing, incomplete or inconsistent information will cause delays. All terms in this document are applicable to the singular as well as the plural forms of such terms.

Detailed filing instructions are found on form CP-7810

1. PROJECT LOCATION

Street Address ¹ 12450 W. Millennium Drive	Unit/Space Number
Legal Description ² (Lot, Block, Tract) Portion of Lots 1 and 2 of Tract 52092	
Assessor Parcel Number 4211-010-105 & 4211-010-114 Total Lot Area	8.23-acres

2. PROJECT DESCRIPTION

Present Use Vacant

Proposed Use Surface Level Parking Lot

Project Name (if applicable) 12450 Millenium Surface Parking Lot

Describe in detail the characteristics, scope and/or operation of the proposed project <u>Construction of one new</u> surface level parking lot including 430 parking spaces and associated landscape improvements.

Additional information attached	☑ YES		
Complete and check all that apply:			
Existing Site Conditions			
Site is undeveloped or unimpression	oved (i.e. vaca	ant)	□ Site is located within 500 feet of a freeway or railroad
 Site has existing buildings (pro permits) 	vide copies o	f building	Site is located within 500 feet of a sensitive use (e.g school, park)
Site is/was developed with use hazardous materials on soil ar dry cleaning, gas station, auto	nd/or groundw	/ater (e.g.	 Site has special designation (e.g. National Historic Register, Survey LA) * *Site is within the transition zone of the Hughes Industrial Historic District

¹ Street Addresses must include all addresses on the subject/application site (as identified in ZIMAS—http://zimas.lacity.org) ² Legal Description must include all contiguously owned properties (even if they are not a part of the proposed project site)

	<u>roposed Project Information</u> (Check all that apply or could apply)		Removal of public right	f protected trees of way	on site or in th	е
	Demolition of existing buildings/structure	S	New constru	ction: Paving/Lan	dscape_square	feet
	Relocation of existing buildings/structures		Accessory use (fence, sign, wireless, carport, etc.)			etc.)
	Interior tenant improvement		Exterior rend	ovation or alteratio	n	
	Additions to existing buildings		□ Change of use <u>and/or</u> hours of operation			
	Grading		Haul Route			
	Removal of any on-site tree	oval of any on-site tree				
	Removal of any street tree	reet tree Phased project				
	Housing Component Information	0 D			- 7-4-1	0
		0 – Demo				
		0 – Demo 0 – Demo				
	Number of Market Rate Units Existing . Mixed Use Projects, Amount of <u>Non-Reside</u>				square f	
	Mixed Use Projects, Amount of Non-Reside	nual Floor Alea.		0	Square i	eel
	Public Right-of-Way Information					
	Have you submitted the Planning Case Ref Is your project required to dedicate land to t If so, what is/are your dedication requireme If you have dedication requirements on mul	he public right-of-v nt(s)? <u>0 </u>	vay? 🗆 YES	☑ NO		
3.	ACTION(S) REQUESTED					
	Provide the Los Angeles Municipal Code (L Section or the Specific Plan/Overlay Section f					
	Does the project include Multiple Approval R	equests per LAMC	12.36? E	I YES 🛛	NO	
	Authorizing Code Section 11.5.7					
	Code Section from which relief is request	ed (if any):				
	Action Requested, Narrative: Plot Plan Ag	proval/Project Per	mit Compliance	to allow construct	ion of a surface	
	parking lot in accordance with Section 7 of the	ne Playa Vista Are	a D Specific Pla	n (Ord. 160,523 &	181,146)	
	Authorizing Code Section Code Section from which relief is request					
	Action Requested, Narrative:					
	Action Requested, Narrative.					
	Additional Requests Attached	⊠ NO				

 ³ Number of units to be demolished and/or which have been demolished within the last five (5) years.
 ⁴ As determined by the Housing and Community Investment Department

4. RELATED DEPARTMENT OF CITY PLANNING CASES

Are there previous or pending cases/decisions/environmental clearances on the project site? VES NO If YES, list all case number(s) Ord. No. 160,523; Ord. No. 170,785; Ord. No. 176,235 (See Attached)

C	ase No.	Ordinance No.:	160,523 amended by 1	76,2	235		
	Condition compliance review	Clarification o	f Q (Qualified) classificati	ion			
	Modification of conditions	Clarification o	f D (Development Limitat	ions) class	ifica	tion
	Revision of approved plans	Amendment t	o T (Tentative) classificat	ion			
	Renewal of entitlement						
	Plan Approval subsequent to Master Conditional Us	se					
For	purposes of environmental (CEQA) analysis, is the	re intent to develop	a larger project?		YES	V	NO
					5276226164257	-	NO
па	ve you filed, or is there intent to file, a Subdivision wi	ith this project?			YES	~	NO
	e you filed, or is there intent to file, a Subdivision will ES, to either of the above, describe the other parts of		larger project below, whe				10000
lfY			larger project below, whe				10000
lfY	ES, to either of the above, describe the other parts of		larger project below, whe				10000
If Y file 5. RE	ES, to either of the above, describe the other parts of d with the City: LATED DOCUMENTS / REFERRALS	f the projects or the		ether	or not	cur	rently
If Y file 5. RE To	ES, to either of the above, describe the other parts of d with the City:	the projects or the		ether	or not	cur	rently
If Y file 5. RE To	ES, to either of the above, describe the other parts of d with the City: LATED DOCUMENTS / REFERRALS help assigned staff coordinate with other Departmer opy of any applicable form and reference number if	f the projects or the nts that may have a known.		oject	or not	e pr	rently
If Y file 5. Re To a c	ES, to either of the above, describe the other parts of d with the City: LATED DOCUMENTS / REFERRALS help assigned staff coordinate with other Departmen opy of any applicable form and reference number if Specialized Requirement Form <u>N/A</u>	f the projects or the nts that may have a known.	a role in the proposed pro	oject	or not	e pr	rently
If Y file 5. Re To a c a.	ES, to either of the above, describe the other parts of d with the City: LATED DOCUMENTS / REFERRALS help assigned staff coordinate with other Departmen opy of any applicable form and reference number if Specialized Requirement Form <u>N/A</u>	f the projects or the nts that may have a known.	a role in the proposed pro	oject	or not	e pr	rently

- e. Mello Form N/A
- f. Unpermitted Dwelling Unit (UDU) Inter-Agency Referral Form N/A
- g. HPOZ Authorization Form N/A
- h. Management Team Authorization N/A
- i. Expedite Fee Agreement N/A
- j. Department of Transportation (DOT) Referral Form N/A
- k. Preliminary Zoning Assessment Referral Form N/A
- I. SB330 Preliminary Application N/A
- m. Bureau of Engineering (BOE) Planning Case Referral Form (PCRF) N/A
- n. Order to Comply N/A
- o. Building Permits and Certificates of Occupancy See Attached
- p. Hillside Referral Form (BOE) N/A
- q. Low Impact Development (LID) Referral Form (Storm water Mitigation) See Attached
- r. SB330 Determination Letter from Housing and Community Investment Department N/A
- s. Are there any recorded Covenants, affidavits or easements on this property?

PROJECT TEAM INFORMATION (Complete all applicable fields)

Applicant ⁵	name Scott Fees				
Company/F	irm Google LLC				
Address:	19510 Jamboree Road				Unit/Space Number
City	Irvine		State CA		Zip Code: 92612
Telephone	(650) 713-9813		_ E-mail:sfees@g	loogle	.com
Are you in e	scrow to purchase the subject prop	erty?	□ YES		2 NO
8 - B	wner of Record Image: Same as ferent from applicant) Google LLC	1.2.2.2	D Different	t from	applicant
Address					Unit/Space Number
City			State		Zip Code:
Telephone			E-mail:		
Company/F					
Address:					Unit/Space Number 4300
	Los Angeles				
Telephone	(213) 223-1451		E-mail: paul.garry	y@ps	omas.com
Name Micl			Construction Ma		
S. 1983	irm CBRE at Google				
					Unit/Space Number
City	Playa Vista		State CA		Zip Code: 90094
Telephone	(424) 302-2302		_ E-mail: mhennes	s@go	ogle.com
Primary C (select only	ontact for Project Information / <u>one</u>)	□ Owner ☑ Agent/	Representative		Applicant Other

To ensure notification of any public hearing as well as decisions on the project, make sure to include an individual mailing label for each member of the project team in both the Property Owners List, and the Abutting Property Owners List.

⁵ An applicant is a person with a lasting interest in the completed project such as the property owner or a lessee/user of a project. An applicant is not someone filing the case on behalf of a client (i.e. usually not the agent/representative).

- 7. PROPERTY OWNER AFFIDAVIT. Before the application can be accepted, the owner of each property involved must provide a notarized signature to verify the application is being filed with their knowledge. Staff will confirm ownership based on the records of the City Engineer or County Assessor. In the case of partnerships, corporations, LLCs or trusts the agent for service of process or an officer of the ownership entity so authorized may sign as stipulated below.
 - Ownership Disclosure. If the property is owned by a partnership, corporation, LLC or trust, a disclosure identifying the agent for service or process or an officer of the ownership entity must be submitted. The disclosure must list the names and addresses of the principal owners (25% interest or greater). The signatory must appear in this list of names. A letter of authorization, as described below, may be submitted provided the signatory of the letter is included in the Ownership Disclosure. Include a copy of the current partnership agreement, corporate articles, or trust document as applicable.
 - Letter of Authorization (LOA). A LOA from a property owner granting someone else permission to sign the application form may be provided if the property is owned by a partnership, corporation, LLC or trust or in rare circumstances when an individual property owner is unable to sign the application form. To be considered for acceptance, the LOA must indicate the name of the person being authorized the file, their relationship to the owner or project, the site address, a general description of the type of application being filed and must also include the language in items A-D below. In the case of partnerships, corporations, LLCs or trusts the LOA must be signed and notarized by the authorized signatory as shown on the Ownership Disclosure or in the case of private ownership by the property owner. Proof of Ownership for the signatory of the LOA must be submitted with said letter.
 - Grant Deed. Provide a Copy of the Grant Deed If the ownership of the property does not match City Records and/or if the application is for a Coastal Development Permit. The Deed must correspond <u>exactly</u> with the ownership listed on the application.
 - Multiple Owners. If the property is owned by more than one individual (e.g. John and Jane Doe or Mary Smith and Mark Jones) notarized signatures are required of all owners.
 - a. I hereby certify that I am the owner of record of the herein previously described property located in the City of Los Angeles which is involved in this application or have been empowered to sign as the owner on behalf of a partnership, corporation, LLC or trust as evidenced by the documents attached hereto.
 - b. I hereby consent to the filing of this application on my property for processing by the Department of City Planning.
 - c. I understand if the application is approved, as a part of the process the City will apply conditions of approval which may be my responsibility to satisfy including, but not limited to, recording the decision and all conditions in the County Deed Records for the property.
 - d. By my signature below, I declare under penalty of perjury under the laws of the State of California that the foregoing statements are true and correct.

Property Owner's signatures must be signed/notarized in the presence of a Notary Public. The City requires an original signature from the property owner with the "wet" notary stamp. A Notary Acknowledgement is available for your convenience on following page.

Signature Print Name Scott Fees, Authorized Signatory	on behalf of	Google LLC	Date <u>8- 19-7</u>	620
Signature			Date	
Print Name				
CP-7771.1 DCP Application Form (12/17/2019)	See	AHaeh	for Motory	Page 5 of 8

California All-Purpose Acknowledgement

Civil Code ' 1189

A notary public or other officer completing this certificate verifies only the identity of the individual who signed the document, to which this certificate is attached, and not the truthfulness, accuracy, or validity of that document.

State of California

County of	Or	inn					
On	8-19-	Joro	before me, _			Motory Ditary Public and	Nuble Title)
instrument by his/her#	ne on the bas and acknowled	lged to me that	he/she/they e	xecuted	the same in his	/her/their authori	, who re subscribed to the within ized capacity (ies) , and that which the person(s) acted,

I certify under PENALTY OF PERJURY under the laws of the State of California that the foregoing paragraph is true and correct.

WITNESS my hand and official seal.

Mole (Seal) Signature

19468	M. MODY
F. mortiles	Commission # 2282854
1 1000 100 10 1000	 Notary Public - California
	/ Orange County
- Same	My Comm. Expires APRIL 15, 202

CP-7771.1 DCP Application Form (12/17/2019)

- 8. APPLICANT DECLARATION. A separate signature from the applicant, whether they are the property owner or not, attesting to the following, is required before the application can be accepted.
 - a. I hereby certify that the information provided in this application, including plans and other attachments, is accurate and correct to the best of my knowledge. Furthermore, should the stated information be found false or insufficient to fulfill the requirements of the Department of City Planning, I agree to revise the information as appropriate.
 - b. I hereby certify that I have fully informed the City of the nature of the project for purposes of the California Environmental Quality Act (CEQA) and have not submitted this application with the intention of segmenting a larger project in violation of CEQA. I understand that should the City determine that the project is part of a larger project for purposes of CEQA, the City may revoke any approvals and/or stay any subsequent entitlements or permits (including certificates of occupancy) until a full and complete CEQA analysis is reviewed and appropriate CEQA clearance is adopted or certified.
 - c. I understand that the environmental review associated with this application is preliminary, and that after further evaluation, additional reports, studies, applications and/or fees may be required.
 - d. I understand and agree that any report, study, map or other information submitted to the City in furtherance of this application will be treated by the City as public records which may be reviewed by any person and if requested, that a copy will be provided by the City to any person upon the payment of its direct costs of duplication.
 - e. I understand that the burden of proof to substantiate the request is the responsibility of the applicant. Additionally, I understand that planning staff are not permitted to assist the applicant or opponents of the project in preparing arguments for or against a request.
 - f. I understand that there is no guarantee, expressed or implied, that any permit or application will be granted. I understand that each matter must be carefully evaluated and that the resulting recommendation or decision may be contrary to a position taken or implied in any preliminary discussions.
 - g. I understand that if this application is denied, there is no refund of fees paid.
 - i. I understand and agree to defend, indemnify, and hold harmless, the City, its officers, agents, employees, and volunteers (collectively "City), from any and all legal actions, claims, or proceedings (including administrative or alternative dispute resolution (collectively "actions"), arising out of any City process or approval prompted by this Action, either in whole or in part. Such actions include but are not limited to: actions to attack, set aside, void, or otherwise modify, an entitlement approval, environmental review, or subsequent permit decision; actions for personal or property damage; actions based on an allegation of an unlawful pattern and practice; inverse condemnation actions; and civil rights or an action based on the protected status of the petitioner or claimant under state or federal law (e.g. ADA or Unruh Act). I understand and agree to reimburse the City for any and all costs incurred in defense of such actions. This includes, but it not limited to, the payment of all court costs and attorneys' fees, all judgments or awards, damages, and settlement costs. The indemnity language in this paragraph is intended to be interpreted to the broadest extent permitted by law and shall be in addition to any other indemnification language agreed to by the applicant.
 - i. By my signature below, I declare under penalty of perjury, under the laws of the State of California, that all statements contained in this application and any accompanying documents are true and correct, with full knowledge that all statements made in this application are subject to investigation and that any false or dishonest answer to any question may be grounds for denial or subsequent revocation of license or permit.

The City requires an original signature from the applicant. The applicant's signature below does not need to be notarized.

Signature:

Print Name: Scott Fees, Authorized Signatory on behalf of Google LLC

Date: ____

OPTIONAL

NEIGHBORHOOD CONTACT SHEET

9. SIGNATURES of adjoining or neighboring property owners in support of the request are <u>not required</u> but are helpful, especially for projects in single-family residential areas. Signatures may be provided below (attach additional sheets if necessary).

NAME (PRINT)	SIGNATURE	ADDRESS	KEY # ON MAP

REVIEW of the project by the applicable Neighborhood Council is <u>not required</u>, but is helpful. If applicable, describe, below or separately, any contact you have had with the Neighborhood Council or other community groups, business associations and/or officials in the area surrounding the project site (attach additional sheets if necessary).

1 1 1 .

ATTACHMENT A

Entitlement request for Plot Plan Approval/Project Permit Compliance to authorize the construction of a surface level parking lot in accordance with Section 7 of the Playa Vista Area D Specific Plan.

Project Name: 12450 Millennium Surface Parking Lot

Site Address: 12450 W. Millennium Drive, Los Angeles

APPLICANT Attn: Scott Fees Google, LLC 19510 Jamboree Road Irvine, CA 92612 REPRESENTATIVE Paul Garry Psomas 555 S. Flower St., Suite 4300 Los Angeles, CA 90071

1. **PROJECT DESCRIPTION**

Project Location

The Project Site is generally located on an approximately 3.8-acre site (approximately 164,256 square feet) northwesterly-adjacent to the Hughes Industrial Historic District of the Playa Vista Area D Specific Plan ("Specific Plan") located within the Westchester-Playa Del Rey Community Plan Area. The proposed development involves two parcels (APN Nos. 4211-010-105 and 4211-010-114) located at 12450 W. Millennium Drive ("Project Site"), which have a combined area of approximately 8.23 acres. The Project Site is bounded by Millennium Drive to the north, a vacant lot to the east, a shared access private driveway to the south Site that extends from Westlawn Avenue to Campus Center drive, and a three-story office building occupied as the IMAX headquarters to the west.

Land Use and Zoning Designation

The Project Site is zoned M(PV) under the Playa Vista Area D Specific Plan ("Specific Plan") which allows limited industrial and commercial uses. Per Section 4.D of the Specific Plan, which permits any land use of the MR2 or C2 zones, surface parking is a permitted use within the M(PV) zone.

Previous Project Approvals

The following previous project approvals are related to the proposed development:

- Ordinance No. 160,523: On November 21, 1985, the City Council established the Playa Vista Area D Specific Plan which designated standards for the redevelopment of the Specific Plan boundary, including the Hughes Industrial Historic District.
- Ordinance No. 170,785: On December 11, 1995, the City Council amended the Playa Vista Area D Specific Plan, which changed the zone and zone boundaries to a portion of the zoning map.
- CPC-2003-5865-ZC-GPA-SP-DA: On August 3, 2004, the City Planning Commission approved and recommended the City Council approve an amendment to the Playa Vista Area D Specific Plan.
- Ordinance No. 176,235: On October 6, 2007, the City Council amended the Playa Vista Area D Specific Plan, which amended development standards and permitted uses for zoning classifications.

- Ordinance No. 181,144: On June 1, 2010, the City Council amended the Playa Vista Area D Specific Plan, which changed the zoning classifications for a portion of the zoning map.
- Ordinance No. 181,146: On June 1, 2010, the City Council amended the Playa Vista Area D Specific Plan, which amended development standards and permitted uses for zoning classifications.
- VTT-52092: On April 13, 1999, Tract 52092 was recorded in the County of Los Angeles, which created 14 new legal lots including the Project Site.
- AA-2014-3057-PMEX: On November 18, 2014, the Advisory Agency approved a Lot Line Adjustment between portions of Lots 1 and 2 of Tract 52092, which adjusted the lot line between the Project Site and the IMAX Building.
- DIR-2016-568-SPP: On April 15, 2016, the Director of Planning approved a Plot Plan Approval/Project Permit Compliance for the construction of a surface parking lot and the renovation of the historic Spruce Goose Hangar. The improvements authorized by this Case involved addition of interior floor area to three of the four existing buildings. Building H15 was authorized for construction of three levels and a mezzanine level.
- DIR-2018-5027-SPP: On November 27, 2018, the Director of Planning approved a Plot Plan Approval/Project Permit Compliance to install 15 on-site signs on the property involved in the Department of City Planning Case (DIR-2016-568-SPP) for renovations to the historic Spruce Goose Hangar.

Proposed Development

This entitlement request for Plot Plan Approval/Project Permit Compliance involves the redevelopment of a currently vacant lot within the Playa Vista Area D campus and construction of a 430 space surface parking lot to support the uses located within the historic Spruce Goose Hangar (Building H15). Under City Planning Case Number DIR-2016-568-SPP, the historic Spruce Goose Hangar was authorized for tenant improvement renovations and construction of parking lots to allow for production support and sound stage uses. The currently utilized surface parking lot constructed for the production support and sound stage uses within the historic Spruce Goose Hangar (Building No. H15) and interconnected buildings (Building Nos. H14 and H16) provides 523 parking spaces including 183 compact parking spaces and 12 handicap accessible parking spaces. This existing parking lot, as approved and constructed, meets and exceeds the parking requirement of 479 parking spaces in Section 9 of the Playa Vista Area D Specific Plan for the uses within Buildings H14, H15, and H16. The proposed surface parking lot, which proposes 430 parking spaces, will serve as additional provided parking, as opposed to required parking. In addition to the parking area, the Project will provide associated landscaping and outdoor recreation space involving seating and an activity lawn for the employees within the historic Spruce Goose Hangar.

Vehicular access to the proposed surface parking lot includes a mid-block driveway entrance from Millennium Drive and a mid-block driveway entrance from the shared access driveway on the southerly boarder of the Project Site that extends from Westlawn Avenue to Campus Center Drive. Pedestrian access is provided from Millennium Drive abutting the northerly side of the Site and the shared access private driveway abutting the southerly side of the Site. All parking spaces and drive aisle widths will be compliant with the requirements of the Playa Vista Area D Specific Plan and the Los Angeles Municipal Code.

The proposed Project includes approximately 36,000 square feet of outdoor open space including an activity lawn, seating with benches and tables, and landscaped walkways. Perimeter fencing at a maximum of six feet in height boarders the recreation area. Pedestrian access into this recreation area includes an entrance at the southeasterly edge of the recreation area from the crosswalk or midblock driveway entrance from the shared access private driveway and a gated entrance at the westerly corner of the recreation area from the proposed parking lot. Accessory structures include a 10-foot tall utility hut located in the easterly corner of the Project Site. New parking lot lighting will be provided throughout the parking lot and recreation area in accordance with Playa Vista Area D lighting standards and as reflected on the proposed plans.

General Information	Street Address	12450 W. Millennium Drive
	APN No's.	4211-010-105 & 4211-010-114
	Zoning	M(PV)
	Lot Area	~8.23 acres
Site Area	Limit of Work Area	~204,658 square feet (~3.8 acres)
Parking	Required Parking*	0 Spaces
	Provided Parking	430 Spaces
Landscape	Required Landscaped Area**	~20,466 square feet (10%)
	Provided Landscaped Area	~46,512 square feet (~22.7%)

Table 1: Project Summary

*Per City Planning Case Number DIR-2016-568-SPP, required automobile parking for the uses within the historic spruce goose hangar has been satisfied by the existing parking lot constructed under this Case.

**Per PVAD Specific Plan Section 8.A.4, minimum landscaped areas of surface parking lots shall be 10 percent.

Requested Entitlements

This application is filed with the intent to implement the previously approved development of the Playa Vista Area D Specific Plan. The Applicant respectfully requests the following entitlement:

1. Plot Plan/Project Permit Compliance approval to authorize the construction of a 430-space surface parking lot in accordance with Section 7 of the Playa Vista Area D Specific Plan Ordinance No. 160,523 amended by Ordinance No. 181,146 (LAMC 11.5.7).

2. FINDINGS

BUILDING STANDARDS

1. Does the proposed building or structure conform to all applicable provisions contained in this Specific Plan (Ord. No. 176,235)?

The proposed Project conforms to all applicable provisions of the Playa Vista Area D Specific Plan.

- USE: The Project proposes a surface parking as the primary use of the Site. This proposed use involves the construction of a new surface parking lot with associated landscaping and an outdoor recreation area to serve the parking demand of the sound stage and production uses in the historic Spruce Goose Hangar. Specifically, the proposed parking lot serves as additional parking for four existing industrial buildings on the Hercules West Campus (Buildings H14, H15, H16, and H21). All parking requirements of the Specific Plan for the uses within these buildings has been satisfied through the existing parking lots approved through DCP Case No. DIR-2016-568-SPP. Surface parking is a permitted use in the M(PV) zone.
- FLOOR AREA: Not Applicable. The proposed Project involves construction of a surface level parking lot and associated landscape improvements. There is one proposed accessory structure to be purposed as a utility and storage enclosure, which does not qualify as Floor Area. Therefore, there is no Floor Area proposed within the Project.
- AREA REQUIREMENTS: The Project proposes the construction of one utility and storage structure located at the easterly corner of the Site. Per Section 4.D.2 of the Specific Plan, the area requirements of the M1 Zone shall apply to property zoned M(PV). As such, no front, side or rear yards are required nor is there a minimum lot area requirement.
- HEIGHT: Per the Specific Plan, the height limitation for any building or structure within the Specific Plan is 140 feet above average mean sea level (AMSL). The proposed Project involves the construction of a utility/storage structure approximately 10 feet in height.
- LANDSCAPE: See landscape discussion in the Landscape, Sign, and Buffering Standards Section below.
- OPEN SPACE: The Project is proposing a surface level parking lot, which is generally classified as a commercial use. The Specific Plan does not require that open space be provided in conjunction with commercial development. Therefore, no open space is required for this Project. Although open space is not required, the Project is proposing landscape improvements including a recreation area involving an activity lawn with seating on the northeasterly side of the Project Site.
- PARKING: The Project proposes to pave, stripe and landscape the Project Site to provide 430 additional parking spaces in excess of required parking to serve the production support uses within the historic Spruce Goose Hanger. The proposed Project is not subject to the parking requirements in Section 9 of the Playa Vista Area D Specific Plan. Parking for the uses within Buildings H14, H15, and H16 has been satisfied by the existing parking lot permitted under Department of City Planning Case No. DIR-2016-568-SPP. The proposed parking lot will serve as additional provided parking.

2. Do any of the proposed buildings cast shadows on any residential development adjacent to properties in this Specific Plan between the hours of 9:00 a.m. and 3:00 p.m. at the winter solstice spring equinox?

The Project does not propose any buildings or structures that will cast shadows on residential development. The Project proposes construction of one utility and storage structure, approximately

10-feet in height, located on the southeasterly corner of the Project Site. The proposed structure location is over 350 feet in distance from the nearest residential development and therefore will not cast shadows on any residential development.

3. Does the design of all proposed buildings or structures have equal consideration to all elevations visible from adjacent major public streets, plazas or pedestrian sidewalks?

The Project proposes construction of one utility and storage structure located on the southeasterly corner of the Project Site adjacent to the shared access private driveway. There are no public streets, plazas or pedestrian sidewalks in the immediate vicinity of the proposed structure. The utility and storage structure is intended to support the private recreation area proposed on the easterly side of the Project Site. As shown on the landscape plan, there is proposed landscaping on the southeasterly side of the storage shed to improve the appearance of the structure from the shared access private driveway.

The design of the parking lot, landscaping, utility/storage structure, and all associated site improvements are tailored to respond to the industrial nature of the Hughes Industrial Historic District, and the requirements for construction within the transition zone of the Historic Resources Treatment Plan. The proposed development of a surface parking lot and utility/storage structure has been designed to be in concert with the existing buildings in the vicinity and complementary to the surrounding environment. The proposed parking lot will be visible from the shared access private driveway located southerly of the Project Site and Millennium Drive located northerly of the Project Site. The parking lot will be screened with landscaping along Millennium Drive to improve visual aesthetics.

4. Will the colors and types of exterior building materials and the façade of any parking structure complement the exterior of adjoining structures?

The proposed project does not involved construction of a parking structure. The Project proposes construction of one utility and storage structure. The structure façade will include corrugated metal siding and roof building materials.

5. Does the proposed building or structure minimize adverse effects of reflective glare?

Not Applicable. The Project does not propose any use of glass or reflective material. The Project proposes a surface level parking lot, an outdoor event and recreation area, and a utility/storage structure. These uses will not have any adverse effects of reflective glare.

6. Are the balconies of a usable dimension?

Not applicable. The project does not propose construction of balconies.

7. Will the façade or landscaping of any parking structure substantially screen automobiles contained therein when viewed from adjacent major public streets, plazas or pedestrian walkways?

Not applicable. The Project does not propose constructing a parking structure. With respect to the proposed surface parking lot, the proposed parking lot sits at an approximately elevation 3-6 feet below Millennium Drive on the northwesterly side of the Project Site. There will be a landscape buffer

from abutting streets including perimeter tree and shrub planting to screen the parking lot from the public sidewalk and roadway on Millennium Drive. The landscape buffer extends approximately 15 feet from the sidewalk on Millennium Drive to the paved parking area.

8. Does the proposed building or structure screen all ventilation, heating or air conditioning ducts, tubes, equipment, or other related appurtenances when viewed from adjacent major public streets, plazas, or pedestrian walkways, unless such appurtenances have been employed as an integral and harmonious component in the design?

The Project proposes one utility and storage structure which will be constructed of corrugated metal screening any utilities from view. The proposed structure is located on the southeasterly corner of the Project Site, which is over 350 feet in distance away from any public streets, plazas, or pedestrian walkways. The proposed structure is intended for storage and will not be occupiable by the general public and does not involve equipment for ventilation, heating or air conditioning.

LANDSCAPE, SIGN, AND BUFFERING STANDARDS

1. Will all open areas (including any roof of any subterranean parking building or structure) not utilized for buildings, driveways, parking area, recreational facilities or walks be landscaped?

The proposed Project includes landscaped areas surrounding and within the surface level parking lot as well as landscaping within the provided event and recreation area on the easterly side of the Project Site. The proposed landscaping is in compliance with the requirements of the Playa Vista Area D Specific Plan through the provision of a minimum of 10% landscaped area within the proposed surface level parking lot. For the Project Site, which is approximately 204,658 square feet in area, approximately 20,466 square feet (10%) of landscaped area is required. The Project will exceed this requirement by providing approximately 46,512 square feet (22.7%) of landscaped area throughout the parking lot, bordering the Project Site and within the provided recreation area on the easterly side of the Site.

2. Will there be any signs? Indicate the location, size and purpose of all proposed signs. Submit elevation of sign.

Not Applicable. There is no signage proposed as part of the surface level parking lot. Any proposed signage will be prepared and submitted to the Department of City Planning as a separate entitlement application.

3. Will the residential area be buffered from commercial or industrial uses where such uses contain sources of noise, odor or other nuisance or hazard not compatible with such residential development?

Not applicable. The Project involves the construction of a surface parking lot and private recreation area for employees within the historic Spruce Goose Hanger, which will not contribute to noise, odor or any other nuisances to nearby residences.

4. Are there any proposed yards which are less than would otherwise be required under this Ordinance?

Not Applicable. The Project involves the construction of one utility/storage structure which is not subject to yard requirements. In addition, the project site is zoned M(PV) and Section 4.D.2 of the Specific Plan establishes that the area requirements of the M1 Zone shall apply. There are no front, side or rear yards required in the M1 Zone.

5. Does the proposed development conform to the standards set forth in Section 8 of Ordinance No. 160,523 concerning Landscape Standards?

Yes, the proposed development conforms to all standards in Section 8 of the Specific Plan as follows:

- A landscape plan has been prepared by a licensed landscape architect and is being submitted as part of this plot plan review package.
- The landscape plan includes the approximate location of proposed landscaping, as well as the scientific and common names of all proposed plant materials.
- The entire perimeter of the parking lot will be screened with a combination of landscaping and trees. Refer landscape plan for more detailed information.
- The total Project Site area including the surface parking lot and recreation area is approximately 204,658 square feet. The total landscaped area proposed within the Project Site is approximately 46,512 square feet, which is approximately 22.7% of the total proposed parking lot area and therefore exceeds the 10% landscaping requirement.
- The construction of the driveway on Millennium Drive to provide vehicular access on the northwesterly side of the Project Site will result in the removal of one existing street tree. This street tree will be replaced with two additional street trees on the Millennium Drive street frontage. No additional street trees are included in this plot plan review package, as they have been previously approved as part of the overall Playa Vista streetscape.
- Tree types have been selected on the basis of attractiveness, hardiness and suitability for the local environment.
- Ground cover will be planted and maintained to achieve complete coverage of landscaped areas.
- There are no artificial plants proposed.

Additionally, the proposed landscaping conforms to the City's Landscape Ordinance (Ordinance No. 170,978).

TRANSPORTATION AND TRAFFIC STANDARDS

1. Is vehicular access to the proposed buildings or structures from divided major or major arterials, from intersecting public roadways or private roadways approved by the Department of Transportation and the City Engineer?

Vehicular access to the Project Site is provided via one driveway located mid-block off of Millennium Drive, a local street, and one driveway mid-block off of the shared access private driveway on the south side of the Project Site. There is an existing median on Millennium Drive, which allows for a right-turn in and right-turn out only driveway. The driveway on the shared access private driveway

allows for both right-turn and left-turn entry or exit. The design of all driveways will be to the satisfaction of the Department of Transportation and the City Engineer.

2. Is vehicular access from divided major or major arterials to driveways approved by the Department of Transportation and the City Engineer?

As part of the plot plan review process, all requisite project information is being submitted to the Department of Transportation and the City Engineer, concurrently with the submittal to the Department of City Planning. Meetings will be held with both LADOT and the Bureau of Engineering to present and discuss proposed access and circulation for the Project. Both departments will provide an approval letter to the Department of City Planning before final approval of the project by the City Planning Department.

3. Do collector streets serving the proposed development intersect the arterial system within the Specific Plan Area in a manner to facilitate the safe and efficient flow of traffic, as approved by the Department of Transportation and the City Engineer?

The street system immediately adjacent to the Project site has been constructed as previously approved by the Department of Transportation and the City Engineer under VTTM Nos. 49104-04, 52092 and 60110-REC.

4. Does the proposed development comply with the provisions of the Coastal Transportation Corridor Specific Plan in effect as of the date of approval of the Plot Plan by the Director of Planning?

The proposed Project will be in compliance with all provisions of the Coastal Transportation Corridor Specific Plan. Per LADOT letter, dated August 16, 2000, CTCSP Ordinance No. 168,999 applies to development within Tract 52092.

No Transportation Impact Assessment (TIA) Fee applies to the Project Site due to transportation/roadway infrastructure improvements that have been implemented in Playa Vista and the surrounding area.

PARKING STANDARDS

1. Does the proposed development conform to the parking standards of Section 9, Ordinance No. 160,523?

The proposed parking lot serves as additional parking for four existing industrial buildings on the Hercules West Campus (Buildings H14, H15, H16, and H21). All parking requirements of the Specific Plan for the uses within these buildings has been satisfied through the existing parking lots approved through DCP Case No. DIR-2016-568-SPP. Therefore, the parking requirements within Section 9 of the Playa Vista Area D Specific Plan are not applicable to the proposed Project. (See parking summary in Question 1 of the Building Standards Section above.)

ENVIRONMENTAL CLEARANCE

The proposed development received environmental clearance in August 1995 in conformance with the California Environmental Quality Act as follows: Mitigated Negative Declaration No. 95-0240-SUB was approved for the Playa Vista Plant Site (TTM 52092) and Addendum to EIR No. 90-0200-SUB(C)(CUZ)(CUB)(State Clearinghouse No. 90010510) was approved for the First Phase Project for Playa Vista (VTTM 49104). In addition to the MND and EIR, a Mitigation Monitoring and Reporting Program was prepared per Section 21081.6 of CEQA.

REFERRAL FORMS:

Specific Plan area

 Sign District (SN) Small Lot Subdivision

Zone Change

PROJECT SUMMARY:

Change of Use

Description of proposed project: Plot Plan Approval to authorize the construction of a surface level parking lot lot and associated landscape improvements in accordance with Section 7 of the Playa Vista Area D Specific Plan Ordinance No. 160,523 amended by Ordinance No. 181,146 (LAMC 11.5.7).

Items 4-7 to be completed by Department of City Planning Staff Only

4. AUTHORIZATION TO FILE: (check all that apply)

Specific Plan/SN

Project Permit O Minor (3 signs or less OR change of use) O Standard (Remodel or renovation in which additions are no greater than 200 sq. ft. more than 3 signs, wireless equipment Wajor (All other projects, e.g. new buildings, remodels that include an addition of more than 200 sq. ft. Modification

- Design Review Board (DRB)
- Pedestrian Oriented District (POD)

□ Sign

Small Lot Subdivision

- Community Plan Implementation Ordinance (CPIO)
- Public Benefit Alternative Compliance
- Zone Variance

1. Address of Subject Property: <u>12450 W. Millennium</u>

Community Design Overlays (CDO)

Neighborhood Oriented District (NOD)

GEOGRAPHIC PROJECT PLANNING REFERRAL

- 2. Name of Community Plan Area: Westchester-Playa Del Rey Community Plan
 - a. Name of Specific Plan, DRB, CDO, POD, NOD, CPIO, or SN, including subarea if applicable: (If this is a Density bonus, Small Lot Subdivision or Zone Variance case, please write in the application type).

APPLICABILITY: This form, completed and signed by appropriate Planning Staff, must accompany any application

submitted to the Department of City Planning regarding any of the following proposed project types:

3. Project Type (check all that apply)

Addition New construction

Playa Vista Area D Specific Plan

Grading

Density Bonus

Other (describe) Project involves grading, paving, striping of a parking lot, and landscape improvements

Renovation

If Change of Use, what is: Existing Use? Vacant Proposed Use? Parking

> Amendment □ Interpretation

> > Not a Project

Adjustment

Exception

Other

Design Review Board

Preliminary Review	Final Review	I	
CDO/POD/NOD			
Discretionary Action O Minor (3 signs or less OR	change of use)		☐ Sign-off only
 Standard (Remodel or rer greater than 200 sq. ft. mo Major (All other projects, etc.) 	novation in which pre than 3 signs, v e.g. new buildings	wireless equipment s, remodels that	☐ Not a Project
Community Plan Implementation	Overlay (CPIO)	×	
 Administrative Clearance (Mul Potentially Historic Resource 	tiple Approvals)	CPIO Adjustment (CPIOA)	CPIO Exception (CPIOE)
Affordable Housing			
Density Bonus		Conditional	Use >35%
7		Public Bene	fit
Small Lot Subdivision			
Consultation completed			
Streetscape Plan			
Consultation completed	🗖 Not a Projec	t or N/A under Streetscape Plan	:
ENVIRONMENTAL CLEARANCE:			(Insert Streetscape Plan Area)
Not Determined			
Categorical Exemption		Environmental Assessment	Form (EAF)
		Other Entitlements needed	
Existing ENV Case Number:			
 Existing ENV Case Number: ENV Addendum Case Number: 			
•			
 ENV Addendum Case Number: PUBLIC NOTICING: Standard (BTC to mail hearing n Special (At time of filing applicar) 	,		()
 ENV Addendum Case Number: PUBLIC NOTICING: Standard (BTC to mail hearing n Special (At time of filing applicar) 	it must pay BTC		/)
 ENV Addendum Case Number: PUBLIC NOTICING: Standard (BTC to mail hearing n Special (At time of filing applicar Abutting owners 	it must pay BTC		/)
 ENV Addendum Case Number: PUBLIC NOTICING: Standard (BTC to mail hearing not special (At time of filing applicar Abutting owners Abutting owners Abutting owners Abutting owners Abutting owners Abutting owners Abutting Abutting owners Abutting Abutting	it must pay BTC	to mail determination letters only	/)
 ENV Addendum Case Number: PUBLIC NOTICING: Standard (BTC to mail hearing n Special (At time of filing applicar Abutting owners 	it must pay BTC		n) -20-1453
	 CDO/POD/NOD Discretionary Action Minor (3 signs or less OR Standard (Remodel or rergreater than 200 sq. ft. model) Major (All other projects, eginclude an addition of more) Community Plan Implementation Administrative Clearance (Multiple) Potentially Historic Resource Affordable Housing Density Bonus Affordable Housing Referral Foreign (Consultation completed) Small Lot Subdivision Consultation completed Streetscape Plan Consultation completed Consultation completed Categorical Exemption 	CDO/POD/NOD Discretionary Action Minor (3 signs or less OR change of use) Standard (Remodel or renovation in which greater than 200 sq. ft. more than 3 signs, 10 Major (All other projects, e.g. new buildings include an addition of more than 200 sq. ft. Community Plan Implementation Overlay (CPIO) Administrative Clearance (Multiple Approvals) Potentially Historic Resource Affordable Housing Density Bonus Affordable Housing Referral Form Off-menu incentives requested Small Lot Subdivision Consultation completed Streetscape Plan Not a Project Not Determined Categorical Exemption	CDO/POD/NOD Discretionary Action Minor (3 signs or less OR change of use) Standard (Remodel or renovation in which additions are no greater than 200 sq. ft. more than 3 signs, wireless equipment Major (All other projects, e.g. new buildings, remodels that include an addition of more than 200 sq. ft. Community Plan Implementation Overlay (CPIO) Administrative Clearance (Multiple Approvals) Potentially Historic Resource Affordable Housing Density Bonus Conditional Affordable Housing Referral Form Public Bene Off-menu incentives requested Small Lot Subdivision Consultation completed Streetscape Plan Consultation completed Invite Clearance NOT Determined

- 1. <u>Appointments</u>: A <u>pre-filing appointment</u> with the assigned planner is required to complete this referral form. City Planning's current *Assignment List* can be found on our website at <u>http://planning.lacity.org</u> under the "About" tab. [After the form is completed an <u>appointment to file</u> your application at the Development Services Centers is also required and must be made via the City Planning website.]
- 2. <u>Review Materials</u>: Review of the application by assigned staff is intended to identify the level of review required for the project and to provide the Applicant with early notification of any issues with regard to requested actions or the adequacy of application exhibits/materials which could subsequently delay processing.
 - **a.** Provide the assigned planner with a copy of this form with items in the Project Summary section completed.
 - **b.** Provide a complete copy of all application materials as specified in the Master Filing Instructions (e.g. completed DCP Application, plot plans, photographs, etc.).
 - **c.** Provide the Specialized Requirements/Findings or Instructions pertinent to your project (e.g. Specific Plan filing instructions, DRB filing instructions, Tentative Tract filing instructions, etc.).
- 3. <u>Other Applicable Approvals</u>: Applicants are strongly advised to obtain a pre-plan check consultation with the Los Angeles Department of Building and Safety (LADBS) to ascertain if there are any other issues or necessary approvals associated with the project/site which should be resolved prior to filing. The design of the proposed project may require alterations in order to comply with the Los Angeles Municipal Code.

City of Los Angeles Department of City Planning WEBSITE: <u>http://planning.lacity.org</u>

DOWNTOWN OFFICES:	Central Project Planning Offices Los Angeles City Hall 200 N. Spring Street, Room 621 Los Angeles, CA	West/South/Harbor Project Planning Offices Los Angeles City Hall 200 N. Spring Street, Room 720 Los Angeles, CA	DSC Metro Counter Figueroa Plaza, 4 th Floor 221 N. Figueroa St. Los Angeles, CA
VALLEY OFFICES:	Valley Project Planning Offices Marvin Braude Building 6262 Van Nuys Blvd., Suite 430 Van Nuys, CA		DSC Valley Counter Marvin Braude Building 6262 Van Nuys Blvd., Suite 251 Van Nuys, CA
<u>WEST LA</u> <u>OFFICE</u> :			DSC West Los Angeles Counter 1828 Sawtelle Blvd., 2nd Floor West Los Angeles, CA 90025

December 9, 2020

Ira Brown City Planning Associate Los Angeles City Planning Department 200 N. Spring Street, Room 621 Los Angeles, CA 90012

RE: Plot Plan Submittal Review for Lot 10 of Tract 52092 12450 W. Millennium Spruce Goose Surface Parking Lot

Dear Ira:

This is to confirm that Playa Capital Company, LLC has reviewed and approved the referenced plot plan submittal with the following condition:

 Prior to issuance of building permits, the applicant shall obtain approval from Playa Vista Parks and Landscape Corporation for removal of street tree and shall be responsible for all costs to replace/restore all streetscape/landscape/irrigation within the parkway impacted by the proposed scope of work.

Brookfield

Residential

Approval is based on substantial compliance with the intent of Playa Vista's Planning and Design Guidelines. Stamped plans are being delivered to City Planning under separate cover. Please contact me should you require additional information.

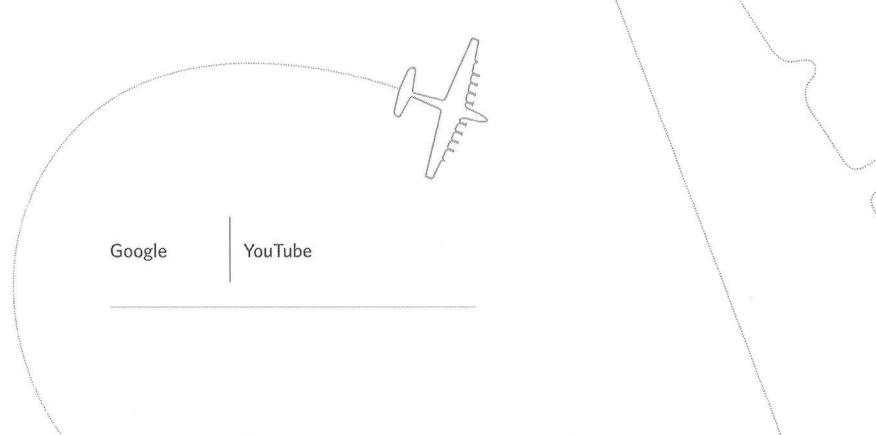
Sincerely,

J. Marc Huffman Vice President, Planning and Entitlements

Cc:

Randy Johnson Michael Hennes


3200 Park Center Drive, Suite 1000 | Costa Mesa, California 92626 | Tel: 714.427.6868 | Fax: 714.200.1835 12265 El Camino Real, Suite 180 | San Diego, California 92130 | Tel: 858.481.8500 | Fax: 858.255.6937 12045 East Waterfront Drive, Suite 400 | Playa Vista, California 90094 | Tel: 310.822.0074 | Fax: 310.821.9429 www.BrookfieldRP.com | www.BrookfieldSoCal.com



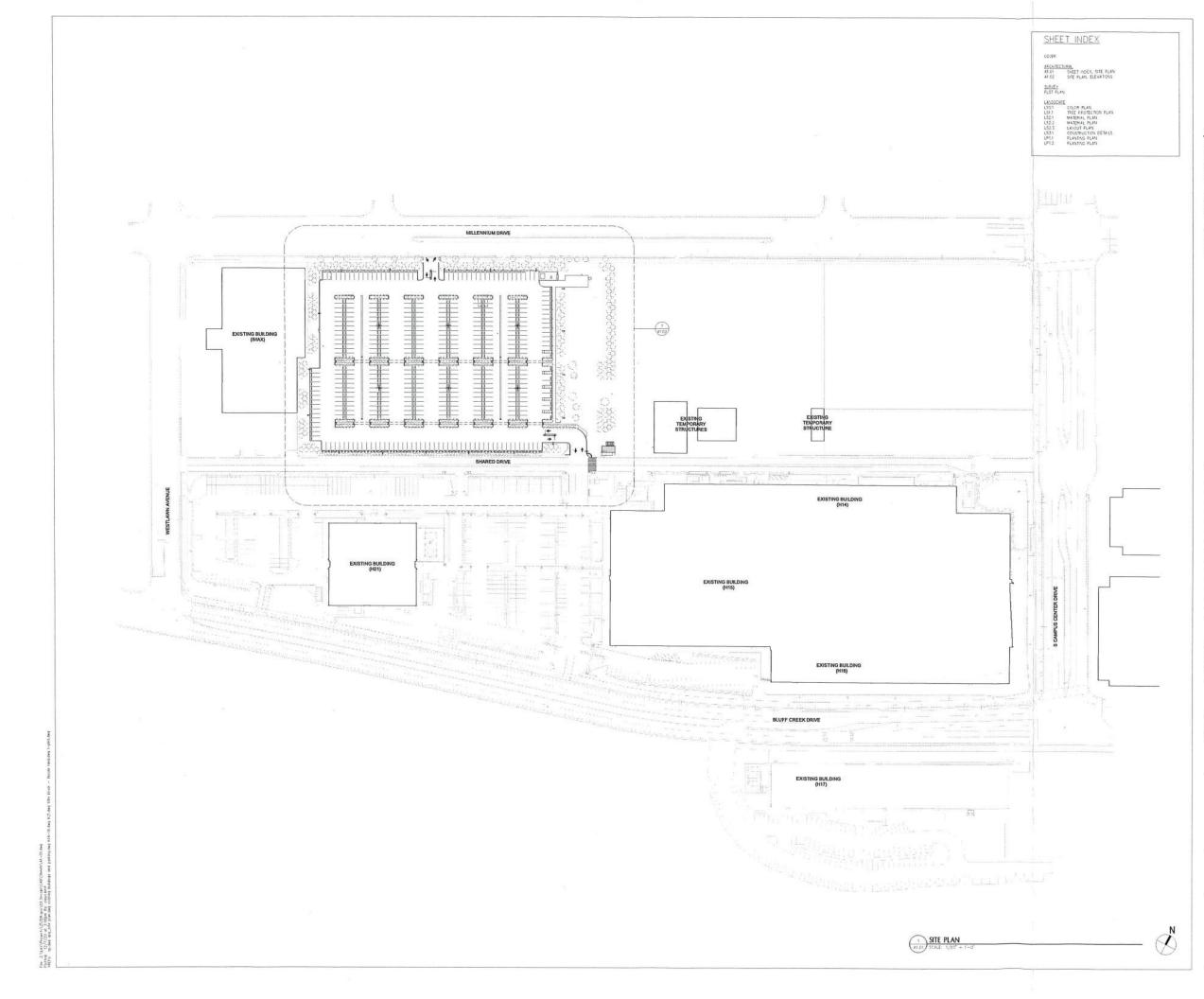
SPRUCE GOOSE

12450 Millenium Surface Parking Lot - Plot Plan Approval

12.02.2020



 Approval is based on substantial compliance with the intent of Playa Vista's Planning and Design guidelines.
 It does not constitute approval based on compliance with any governmental codes, regulations, or law.



7	1			
/	(7		-
MARK OF	ALL IS	UASCA AND	HTECTIL	

Lemma Contro, FAJSCA ANC PORTUNE ISATTLE INATHONIC DE INTRODUCE DE INO

Consultanta CIVIL, ELECTRICAL, LIGHTING ARUP 900 Witshine Bird., 19th Floo Los Angeles, CA 90017 T 310-578-4400

LANDSCAPE ARCHITEC ATLASLAB 2523 J Street, Suite 201 Sacramento, CA 95818 T 916-290-9366

SURVEY, PERMIT EXPEDITIN PSOMAS 555 Flower Street, Suite 4300 Los Angeles, CA 50071 T 213-223-1400

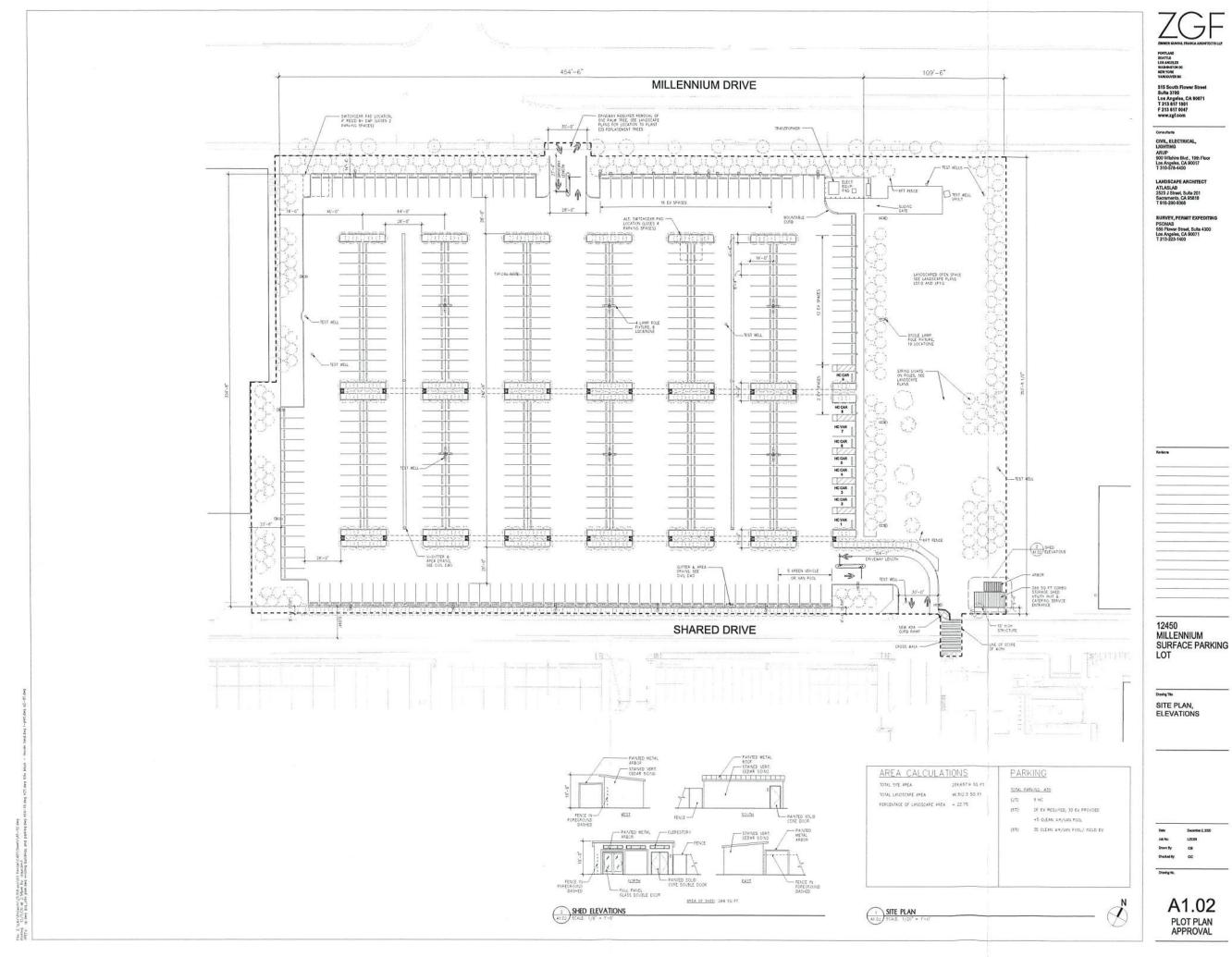
12450 MILLENNIUM SURFACE PARKING LOT

Redsicra

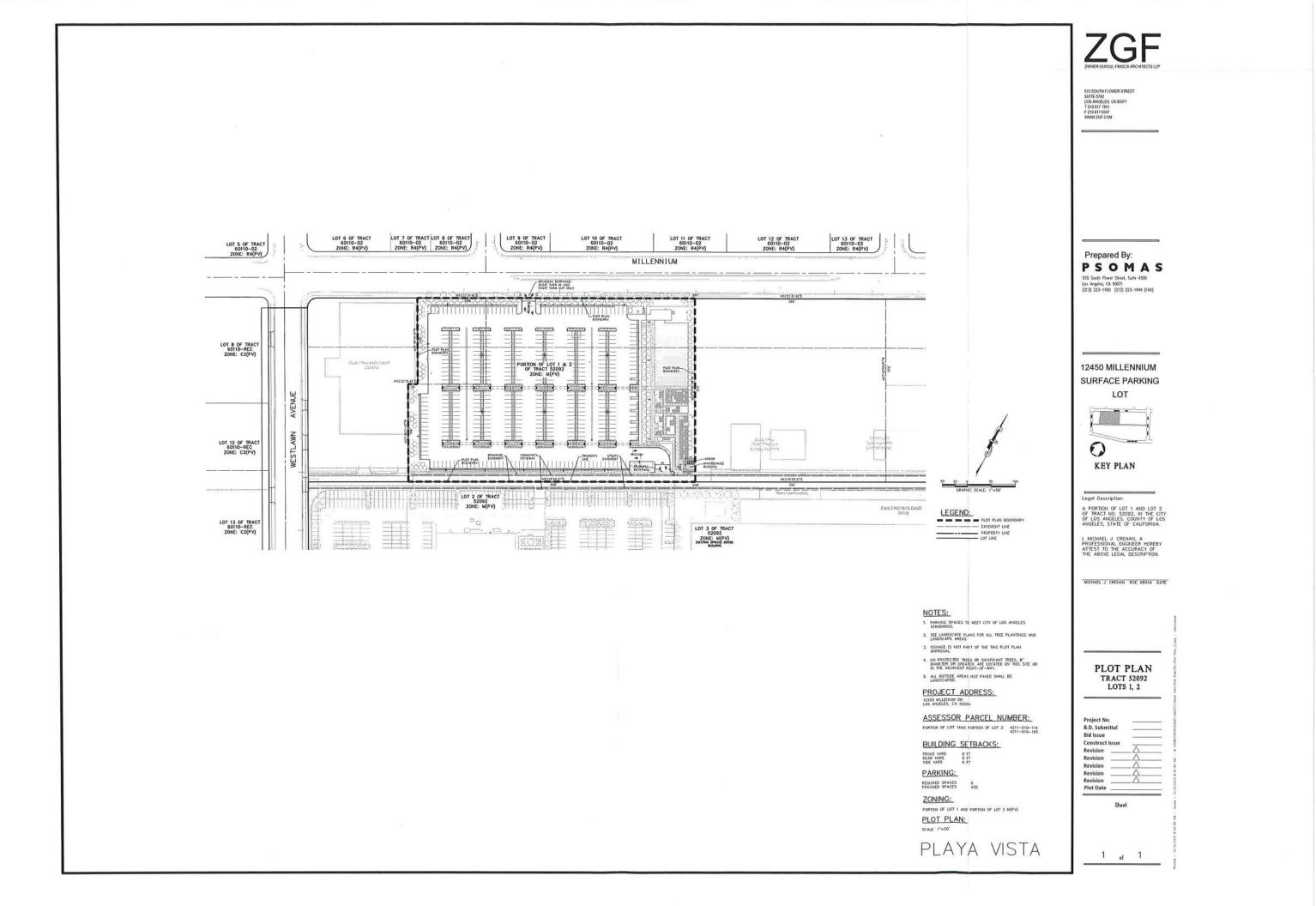
Drawing Tile SHEET INDEX, SITE PLAN

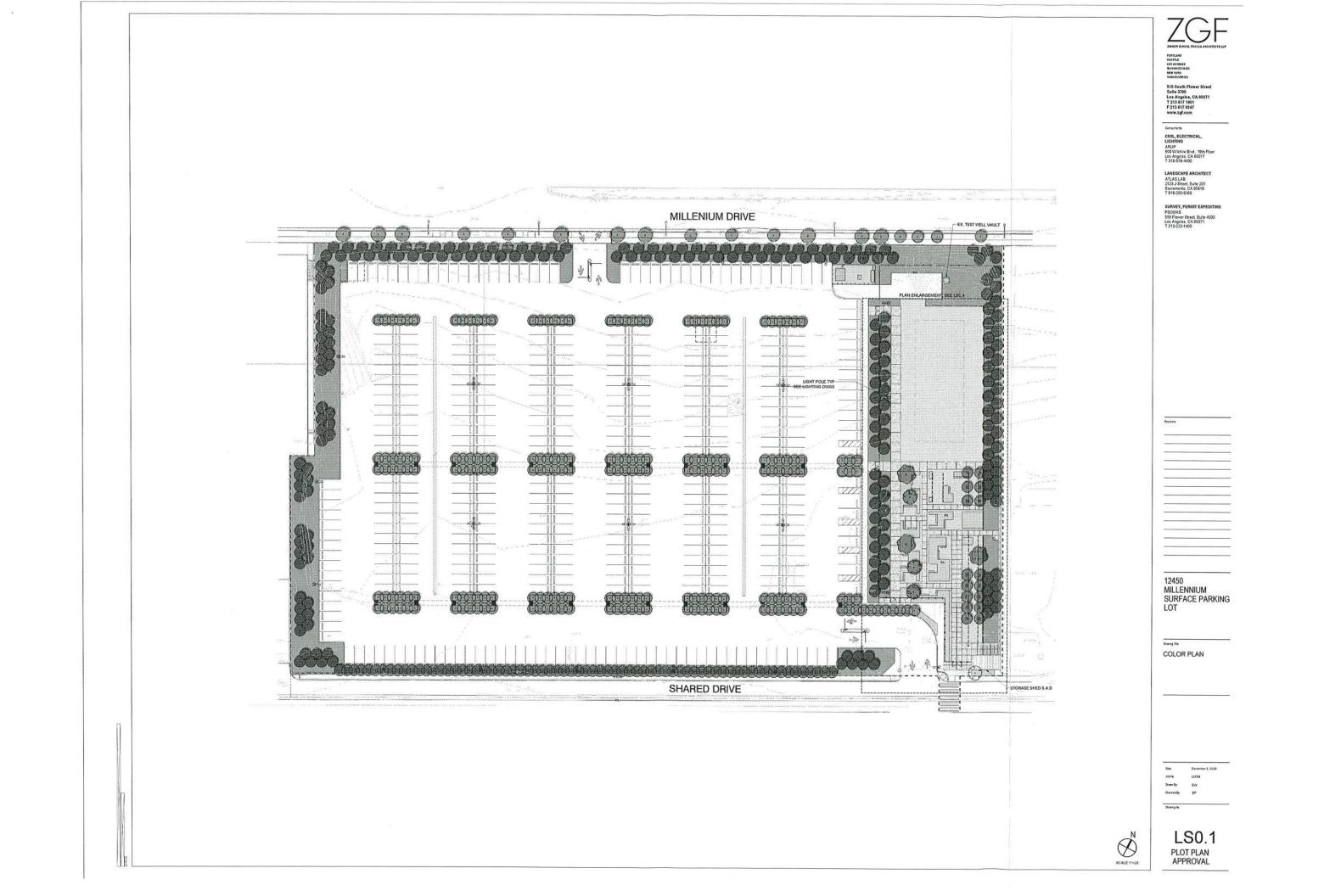
Data Job No: Down By Checkad By L35391 C8 CC Drawing No.

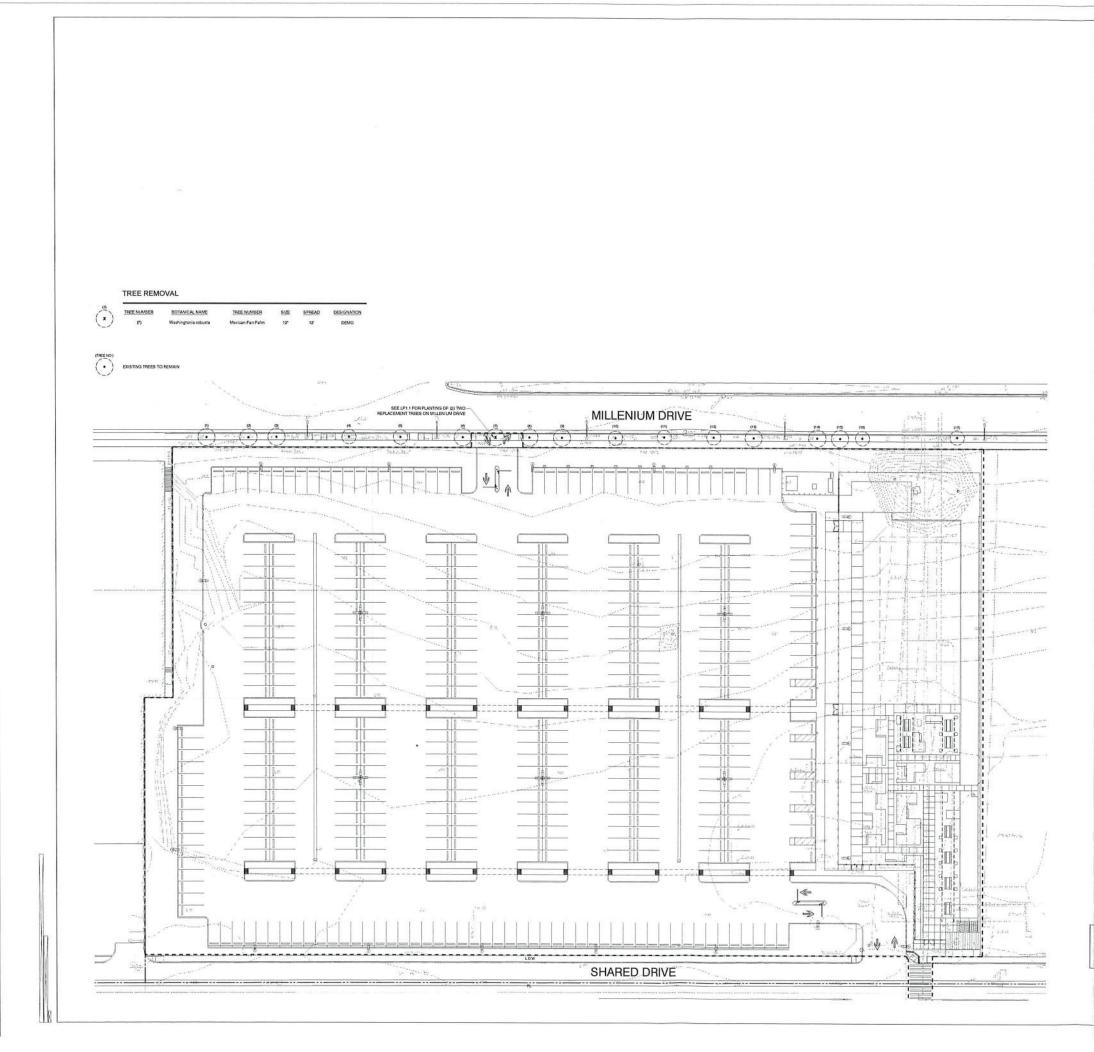












7	1	~	
/		7	F
DWHER CLA		SCA ARCH	TECTSLEP

PORTLAND SEATTLE LOS ANGELES MAININGTON DO NEW YORK VANCOUVER BC

515 South Flower Street Suite 3700 Los Angeles, CA 90071 T 213 617 1901 F 213 617 0047 www.zgf.com

Consultants CIVIL, ELECTRICAL, LIGHTING ARUP 900 Wilshire Bivd. 19th Floor Los Angules, CA 90017 T 310-578-4400

LANDSCAPE ARCHITECT ATLAS LAB 2523 J Street, Suite 201 Sscramento, CA 95516 T 916-290-9366

SURVEY, PERMIT EXPEDITING PSOWAS 555 Flower Street, Suite 4300 Los Argeles, CA 90071 T 213-223-1400

AGREE TO COMPLY WITH THE REQURREMENTS OF THE WATER EFFICIENT LANDSCAPE ONDERINGE AND SUBMIT A COMPLETE LANDSCAPE DOCUMENTATION PACKAGE BY: 47-UCNO: 6175 DATE: 2020-06-11



Drewn By	\$W
Decked By	EP
Drawryth	

125318

December 2, 2020

Dvis Jub Fik

12450 MILLENNIUM SURFACE PARKING LOT

TREE PROTECTION PLAN

> LS1.1 PLOT PLAN APPROVAL

GENERAL NOTES

THE CONTINUCTOR ADRESS THAT, IN ACCORDANCE WITH GENERALLY ACCEPTED STRUCTOR INVACIDES. THE CONTINUCTOR RECORRECT TO ASSUME FOLLA AD CONFLICT STRUCTOR INVACIDES. THE CONTINUCTOR RECORDED TO ASSUME TO ASSUME THE ADD CONTINUES AND ADD TO A DEPOSITOR TO ADD PLETE

HALL BE ADEQUATELY SHORED. BRACED AND SHEETED SO THAT THE EARTH THE MUD SO THAT ALL EXISTING IMPROVEMENTS OF ANY KIND WILL BE FULLY MADE, ANY DAVAGE RESULTING FROM A LICK OF ADEQUATE SHORING. E. ANY DAMAGE RESI SHALL BE THE RESPO HE CONTRACTOR AND HE SHALL EFFECT INSE, WHERE THE EXCAVATION FOR A

REMENTS OF THE CALIFORNA NERAL INDUSTRY

THE ACTION TO PREVENT THE FORMATION OF AN

LITES AND MEROVEMENTS ARE SHOWN IN THEIR APPROXIMATE LOCATION

LITIES AND IMPROVEMENTS THAT BECOME DAMAGED DURING CONS

ON OF PUBLIC UTILITIES SHALL BE CONDUCTED IN AC

BONDS PERMITS FTC

THE CONSTRU

IF ARCHE

THE USE OR INSTALLATION OF

15. THE CONTRACTOR MUST MEET AND IMPLEMENT ALL NPDES. SWIPP, AND ERO REQUIREMENTS IN EFFECT AT THE TIME OF CONSTRUCTION.

16. SHOULD IT SUFFICIENTLY DET LABING AT (916) 2 SHOULD IT AFPEAR THAT THE WORK TO BE DONE OR ANY N RCIENTLY DETAILED OR EXPLAINED ON THESE PLANS. THE CO TTER RELATIVE THERETO IS NOT TRACTOR SHALL CONTACT ATLAS LAYOUT NOTES

LAYOUT LEGEND

τ

TEO

SP

.

LL VERTY ALL UTUTIES, SINOIS, EXISTING CONDITIONS AND OMERICINE CAMENONS WORK, ALL DACRETANCIES OR DUESTIONS SHULL BE INFOUGHT RE UNGGAVE AND HERE FOR HERE UTUTION REIONS SUPERCEED ALL SOLUD DOTINICIES AND DIMENSIONS. E FROM THE FACE OF THE BULDING WALL, MONO FOURS EDGE OF WALK. E FROM THE FACE OF THE BULDING WALL, MONO FOURS EDGE OF WALK. ___EJ VENSIONE SHUMH NOR "THEMRE OF COLUMN UNLESS OTHERWISE HONKING IN THE ADDITION OF THE ADDITION OF THE ADDITION AND THE ADDITIONAL ALL DARRANDONS AT FRANDWING AND ADDITIONAL ALL RETURN RADI AND CURB DATA ARE TO FACE OF CURB. WHENEVER BOTTOM OF WALL (BW) ELEVATION IS GATEN, IT IS FIN ATION AT FACE OF WALL CONTROL JOINTS IN S BUILDING LOWING L EWALKS SHALL BE SPACED PER LAYOUT PLAN. ERWSE SHOWN O NOS FOR GENERAL SYSTEM REQUIREMENTS AND FOR LOCATION OF VG. SHRUB AREAS, LAWN ONCRETE PAYING OR MOW

DATONS. CONTRACTOR TO EXSURE A FLUSH DONOMON BETWEEN NEW AND EXISTING. REFER TO GEOTECHNICAL REPORT FOR ADDITIONAL INFORMATION. SECTIONS ORCEMENT, AND PREPARATION IN CASE OF DISCREPANCY THE GEOTECHNICAL

VIANS, POTS, AND SITE FLENTLIN

F.O.B. FACE OF BUILDING TYP. TYPICAL EQ EQUAL CONT CONTINUOUS ALL CONGRETE PAVEMENTS SHALL BE DOWELED INTO CURBS, SIDEWALKS, AND BUILDING LU TYPICAL DETAILS SHALL APPLY LAVESS NOTED OTHERWISE. NY AND ALL WORK WITHIN CITY OF SACRAMENTO RIGHT OF WAY SHALL CONFORM TO ALL FICATIONS. LED FOR ALL SITE FURNISHINGS, SPORTS EQUIPMENT, ETC. IN AVIVS, DECOMPOSED GRAVITE, CONCRETE PAVINS, AND BLOC ADE. N SHALL BE FROTECTED AS REQUIRED. ANY DAMAGED ITEMS. CED AT THE CONTRACTORS EXPENSE TO THE FULL BE RESPONSIBLE FOR ANY COORDINATION WITH SUBCONTRACTORS A LEN OFFRATORS AND FAY TIENE AND AND WILL BE BASED ON HORIZONTAL MEASUREMENTS. LINE TYPES AND SYMBOLS SHOWN WITHIN THE PLAN SET RESERVICE THE RE PART OF THE SOCIED OF WORKS ALCLOSTS AND SHOWN FOR CAMPICATI INDICATE EVERY MODIAL INSTANCES OF SUCH WORK THE CONTINUETOR ACTION TO AVYTHEME INCLUDIES BUT NOT UNITED TO PAYNAS WALLS.

SCD.	SEE CIVILS DRAWINGS	
SAD	SEE ARCHITECTS DRAWINGS	
SSD	SEE STRUCTURAL'S DRAWINGS	
SIM	SIMLAR	
R	RADIUS- ALL RADI GIVEN FOR WALLS ARE DIVENSIONED TO OUTSIDE OF WALLS	
\mathcal{A}	ALIGN	
۶	CENTERLINE	
PL	PROPERTY LINE	
EQ	EQUAL	
PA	PLANTING AREA	
LOW	LIMIT OF WORK	
\bigcirc	EXISTING TREES (OFFSITE)	

EXPANSION JOINT LOCATE AS SHOWN, AT ALL JOINTS BETWEEN PAYING & WALLS, AND AT ALL CHANGES IN PAYING MATERIAL

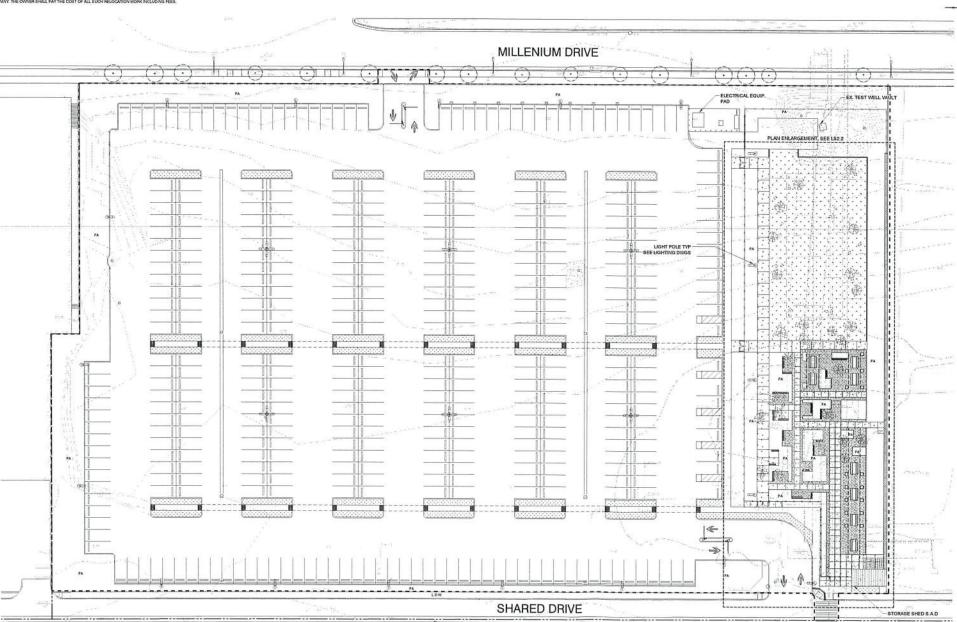
CONTROL JOINT

TO BE DETERMINED

POINT OF BEGINNING

TREAD

SPACING



.

SYMBOL	DESCRIPTION	DETAL
	FERMEABLE PAVER, ADUASTORM TECHOBLOC GRAY PAVER W/ 1,4* AGGREGATE INFIL	14.53.1
2	CONCRETE TYPE 1: GRAY CONCERETE W/ D/POSED AGGREGATE RNGH	SCD
	CONCRETE TYPE 2 GRAY CONCRETE W/ BROOM FINISH	800
A	ARTIFICIAL GRASS SYSTEM WRI: FELDTURF COMMERCIAL DIVISION YEAP. (High Hommercial com/applications/andicaping/ NUTWEG FREMUM	41.53.1
3	16HY16W SALVAGED WOOD BENCHES: DETAIL TO MATCH EXISTING SPRUCE GOOSE WOOD BEINCHES, WOOD SOURCE TED	
	AGGREGATE MULCH: 1/4-1/2" ROCK	
四	CAFE STRING USHTS MOUNTED ON 9" HIGH POWDER COATED POLE STRING LIAMTS 24" O.C. SPACING WRR PRAVIS USHTING WODEL KINGER OBW 36: 12 PLED: S14F-34K-150 DSR3-PCB	31531
•	6' HIGH SECURITY FENCE	SAD
	6' HGH 8' WDE DOUBLE LEAF GATE	SAD
10	16' WOE ROLLING GATE 6' HIGH	SAD
	PICING TABLE NER LANDSCAPE FORMS MODEL: HARVEST WITH BENCH, DINING HEIGHT HOPE - LEAR GREEN	
1	DINNS CHAR MRR FRINCIBUSA MODEL SUPPRISING TEAX CHAR COLOR ICE MINT QTY: 60	
<u> </u>	LOUNGE CHAR MRR FERMOBIUSA MODEL SUPPRESING TEAK LOW ARMCHAR ODLOR ICE MINT OTIC 50	
11	MOVABLE DNING TABLE WRIT FERMOD USA MODEL IBSTRO 307 NOUND TABLE COLOR ICE MINT OTY: 15	
13)	SHADE UMBRELLA WRI, LANDSCHEF FORMS MORE: FAVARGIS BY TUUCI FUATATION CLASSIC HEXAGON 125 5" WIDTH QTY28	
16	6' HIGH DECORATIVE STEEL FENCE	SAD

民国

....

 $\left[\cdot \right] \cdot \left[\cdot \right]$

in an

因



FORTLAND TEATTLE LOS ANGELES MASHINGTONICC MEM TORX VANCOUVER BC

515 South Flower Street Suite 3700 Los Angeles, CA 90071 T 213 617 1991 F 213 617 0047 www.zgf.com

Consultants CMUL ELECTRICAL, LIGHTING ARUP 500 Wishire Bivd, 19th Floor Los Angeles, CA 50017 T 310-578-4400

LANDSCAPE ARCHITECT ATLAS LAB 2523 J Street, Suite 201 Sacramerto, CA 95816 T 916-290-9366

SURVEY, PERMIT EXPEDITING PSOMAS 555 Flower Street, Suite 4300 Los Angeles, CA 90071 T 213-223-1400

12450 MILLENNIUM SURFACE PARKING LOT

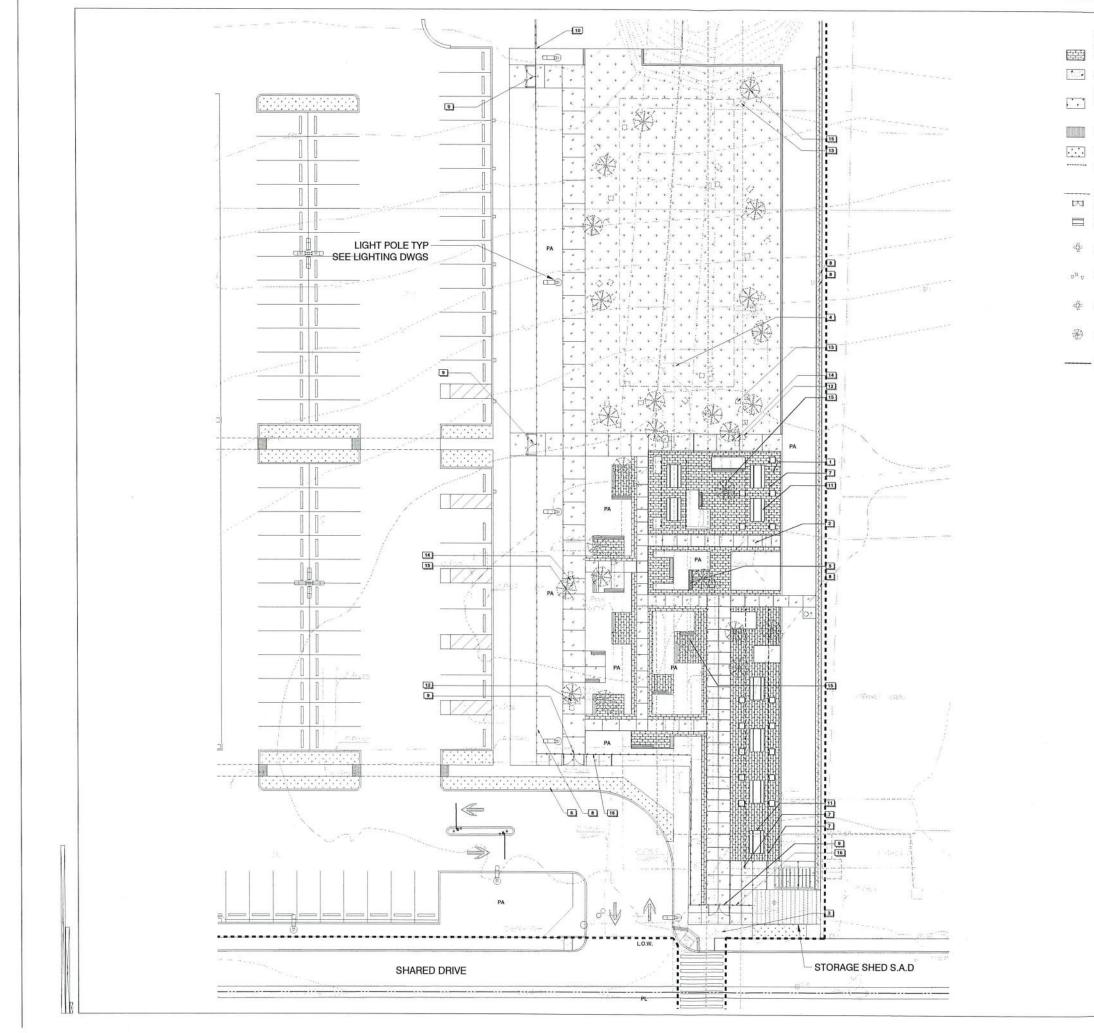
Drawing Title MATERIAL PLAN

Dute December 2, 2020 J16 74 135228 Drawn By EW Checkse By EP

Drawingth







SYMBOL	DESCRIPTION	DETAS
	FERMEABLE PAVER ADUASTORM TECHOBLOC GRAY FAVER W/ 1/4* AGGREGATE INFILL	14.53.1
2	CONCRETE TYPE 1: GRAY CONCEPTE W EXPOSED AGGREGATE FINSH	SCD
3	CONCRETE TYPE 2: GRAY CONCRETE W/ BROOM FINSH	SCD
•	ARTIFICAL GRASS SYSTEM MRR FELDTURF COMMERCIAL DIVISION Https://feldtureormworla.com/applications/andscaping/ NUTVES FREMUM	44.53.1
5	TERXITIW SALVAGED WOOD BENCHES: DETAIL TO MATCH EXISTING SPRUCE GOOSE WOOD BENCHES, WOOD SOURCE TED	
6	AGGREGATE MULCH: 1/4-1/2" ROCK	
	CAFE \$TRING LIGHTS MOUNTED ON 9' HIGH POWDER COATED POLE STRING LIGHTS 24'D C. SPACING WR PRAVIS LIGHTING WDDE LINGER DUWG-12PA ED 314F-24K-150-DSRG-PCB	24531
	6' HIGH SECURITY FENCE	SAD
	6' HIGH, 8' WIDE DOUBLE LEAF GATE	SAD
10	16' WDE ROLLING GATE 6' HIGH	SAD
m	PICNO TABLE MFR. LANDSCAPE FORMS MODE: HAVEST WITH BENCH, DINNS HEIGHT HOPE - LEAF GREEN	
12	DINING CHAIR MRT FERMOB USA MODEL SUMPISSING TEAK CHWR COLOR ICE MINT COLOR ICE MINT CITY, 60	
12)	LDUNGE CHAR MRI FEMODE USA MODEL: SUPPRISING TEAX LOW ARMCHAR DOLOR ICE MINT OTT: 50	
14)	MOWABLE DINING TABLE MRI FERMOB USA MORE: BISTING SA ROUND TABLE COLOR ICE MINT CITY. 15	
(15)	SHADE UMBRELLA MFRI LANDSCAPE FORMS MODEL FANASOLS BY TULCI PLATIATION CLASSIC HEXAGON 125 D'WDTH OTY 29	
16]	6' HIGH DECORATIVE STEEL FENCE	SAD



Consultants CML, ELECTRICAL, LIGHTING ARUP 900 Withine Bivd, 19th Floor Los Angeles, CA 80017 T 310-578-4400

LANDSCAPE ARCHITECT ATLAS LAB 2523 J Street, Suite 201 Sscramento, CA 95816 T 916-290-9366

SURVEY, PERMIT EXPEDITING PSOVAS 555 Flower Street, Sultz 4300 Los Angeles, CA 90071 T 213-223-1400

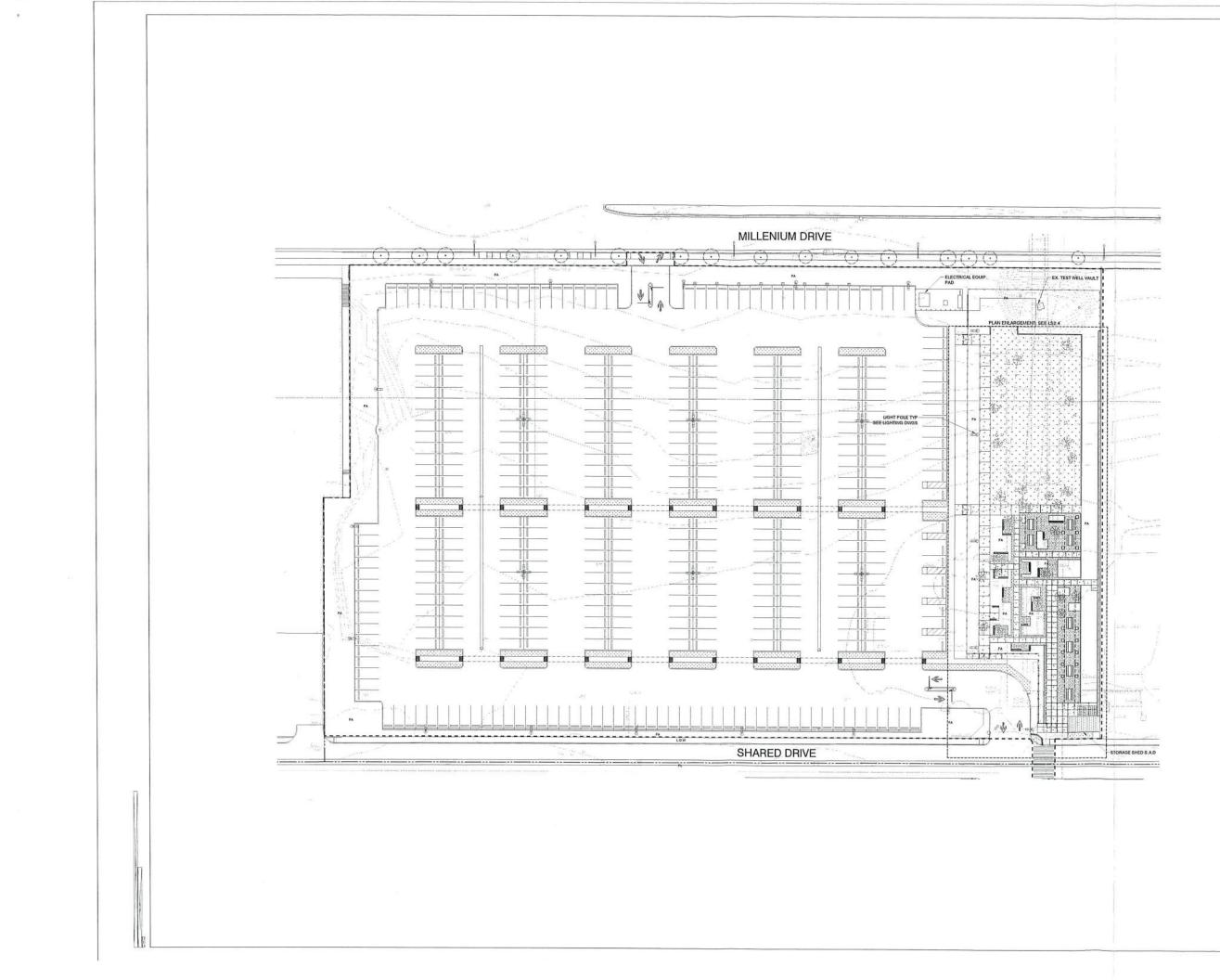
12450 MILLENNIUM SURFACE PARKING LOT

Drawing Title MATERIAL PLAN

Date John Tak Drawn By Checked By December 2, 2020 121219 EW. EP DrivingNa









Censultants CMIL, ELECTRICAL, LIGHTING ARUP 900 Wishire Bivd., 19th Floo Los Angués, CA 50017 T 310-578-4400

LANDSCAPE ARCHITECT ATLAS LAB 2523 J Street, Sute 201 Sacramento, CA 95516 T 916-290-9366

SURVEY, PERMIT EXPEDITING PSOMAS 555 Flower Street, Suite 4300 Los Angeles, CA 50071 T 213-223-1400

12450 MILLENNIUM SURFACE PARKING LOT

Dueng Tite LAYOUT PLAN

Dute Job He Drawn Ry Checked By December 2, 2020 12535 BW EP

Daving th





PLANTING NOTES			AREA CALCULATIONS		0
GENERAL	11. PROCUREMENT OF PLANT MATERIAL SHALL NOT BE UMITED TO	SUEMTTALS			(•) EXISTING TREE TO REMAIN
TREE PROTECTION NOTES IN GENERAL NOTES SHALL APPLY. ALL WORK SHALL BE PERFORMED BY FERSIONS FAMILIAR WITH PLANTING WORK AND UNDER THE SUPERVISION OF A CUAUFIED PLANTING FOREWAN.	NORTHERN CALIFORNA, CONTRACTOR SHALL BE RESPONSIBLE FOR ALL TRUCKING, INSPECTIONS, AND INCIDENTIALS FOR PROVIDING PLANT MATERIAL FROM SOURCES OUT OF STATE AS REQUIRED BY THE PROJECT PLANTING PLAN.	 CONTRACTOR MUST SUBMIT ALL TESTS: PRODUCTS, ACCESSORIES, CUT SHEETS OF ALL ITEMS SPECIFIED FOR FEWEW AND APPROVAL PRIOR TO INSTALLATION. 	TOTAL SITE AREA TOTAL LANDSCAPE AREA	204,658 SQ FT 38,149 SQ FT	1 <u>.</u>
ALL QUANTITIES AND PLANT COUNTS ARE FOR THE CONVENENCE OF THE CONTRACTOR, IN CASE OF DISCREPANCIES, THE PLAN SHALL GOVERN	12 AMINMUM THREE (3) INCH LAYER OF WOOD MULCH. RED-GRO SHREDDED CEDAR BARK MULCH. CR APPROVED EQUAL SHALL BE APPLIED CN ALL BYOGED SOL SUPPACES OF PLANTING AREAS EXCEPT IN THIS FARA	2. ALL PLANT MATERIAL MUST BE REVEWED AND APPROVED BY THE LANDSCAPE ARCHITECT PRICH TO DELIVERY, CONTRACTOR SHALL SUBMIT	PERCENTAGE OF LANDSCAPE AREA	= 18.6%	
THE LANDSCAPE ARCHITECT RESERVES THE RIGHT TO MAKE UBSTITUTIONS, ADDITIONS, AND DELETIONS IN THE PLANTING SCHEME AS INFY FEEL RESEARV WHILE WORK BIN PROGRESS, UPON APPROAL BY	OR PROVIDING HABITAT FOR EENEFICIAL INSECTS OR OTHER WILDLIFE UP TO 5%	PHOTOS OF ALL SHRUIDS, GROUND COVERS, WINES, AND TREES FOR PRELIMINARY REVIEW AND APPROVAL			
THE OWNER SUCH CHARGES ARE TO BE ACCOMPANED BY EQUITABLE DAYS TWENTS IN THE CONTRACT FRICE, WHEN NECESSARY.	SOLS	3. PLANT MATERIAL NOT APPROVED BY THE LANDSCAPE ARCHITECT MAY BE SUBJECT TO REMOVEL AND REPLACEMENT WITH APPROVED PLANT MATERIAL AT NO ADDITIONAL COST TO THE CONTRACT OR OWNER.			
PLANT MATERIAL LOCATIONS SHOWN ARE DIAGRAMMATIC AND MAY BE USUBCT TO CHANGE IN THE FIELD BY THE LANDSCAPE ARCHITECT, PLANT OCATIONS ARE TO BE ADULTED IN THE FIELD BS DECESSARY TO SCREEN	 THE CONTRACTOR MUST PROVIDE AN AGRICULTURAL SUITABILITES AVALYSIS FOR ALL SOLS EXISTING AND IMPORTED INCLUOING BUT NOT UNITED TO EXISTING OWSITE SOLS IMPORTED TOPROL LINK TREATED 	4 SUBWIT SAMPLES OF PAYERS, AGGREGATE MULCH AND CEDAR MULCH TO LANDSCAPE ARCHTECT FOR APPROVAL PROR TO INSTALLATION			
INTERNAL NOT BLOCK WINDOWS, BLOCK SIGNS NOR IMPEDE ICCESS.	AREAS, AND ALL AMENDMENTS. RECOMMENDATIONS FOR AMENDMENTS CONTAINED IN THIS ANALYSIS ARE TO BE CARRIED OUT BEFORE PLANTING	MUNICIPAL REQUIREMENTS 1. ALL OFF-SITE PLANT MATERIAL TO BE INSPECTED & APPROVED BY CITY			
6. THE DESIGN INTENT OF THE PLANTING PLAN IS TO ESTABLISH AN ATTRACTIVE MATURE LANDSCAPE AFPEARANCE, FUTURE PLANT GROWTH	OCCURS. PROVIDE 2 TESTS AT # DEPTH AND 2 TESTS AT 34" DEPTH THROUGHOUT THE SITE PROVIDE ADDITIONAL TESTING (ONE # AND ONE 24" DEPTH TEST FER 32 000 SF FOR AREAS WHICH WERE LIVE THEATED). EACH	REPRESENTATIVE AND LANDSCAPE ARCHITECT PROR TO INSTALLATION 2. DURING THE INSTALLATION OF LANDSCAPING AND IRRUGATION AND			
WILL NECESSITATE TRUMING AND IN SOME CASE REMOVAL OF TREES AND SHRUBS AS AN ON-GOING MAINTENANCE PROCEDURE.	TEST SAMPLE SHALL CONTAIN 3 REPRESENTATIVE SOIL SAMPLES, ALL LIVE TREATED PLANTING AREAS SHALL BE REMOVED AND REPLACED WITH IMPORT TOP SOIL AT NO COST TO THE OWNER, ALL TESTING SHALL BE PARD FOR BY	FROR TO THE BSUANCE OF A BUILDING OCCUPANCY PERMIT, THE LANDSCAPE ARCHITECT MUST OBSERVE AND MONITOR THE INSTALLATION OF MATERIALS TO VERIFY CONFORMANCE TO THESE PLANS CONCEL APPROVED.			
7. ALL PLANTING AREA MUST BE IRRIGATED WITH AUTOMATIC IRRIGATION	THE CONTRACTOR, FOR BID PURPOSES AMEND ALL SOIL WITH 6 YARDS OMRI COMPOST AN BS OVER MAND YOU BS OF GRO DOWNER BUILDED AND WINDER	THE LANDSCAPE ARCHITECT SHALL PROVIDE A WRITTEN LETTER TO			

ALL PLANTING AREA MUST BE IRRIGATED WITH AUTOMATIC STEM. IRR GATION SYSTEM SHALL BE FULLY AUTOMATED AND "ERATIONAL WITH FULL COVERAGE PRIOR TO PLANTING.

CONTRACTOR TO REVIEW ALL EXISTING, PROPOSED, & AS BUILT IN PLANS PROR TO CONSTRUCTION, CONTRACTOR TO TAKE AUTIONS IN EXCANATION OF ALL TREE PLANTING PTS, CONTRACTOR TO I'V LANGGARE ARCHITECT OF ANY CONFLICTS FOLIND DURING

ALL PLANS PRIOR TO THE BI ON IN ALL EXC

JUTES 3 MNMUM

JVIDE AND ARRANGE FOR PLANT MATERIAL THRU ROKERS, OR DIRECT PURCHASE AS REQUIRED JION OF THE PROJECTS PLANTING PLAN IT WITHIN 50 DAYS AFTER AWARD OF A BID A RED PLANT MATERIAL CONTRACT

ACHTECT SHALL BE REPLACED ACHTECT SHALL BE REPLACED WHCHIS NOT SECURED AND IS SHALL BE UP SIZED FLAN MATERIAL SHALL BE UP SIZED FLAN MATERIAL STATION OF THE WATATION OF THE

COMPOST SOLBS OVPSUM AND TOOLBS OF GRO POWER PLUS 5:3:1 W/M PER 10005F, CONTRACTOR TO SUBMIT ALL DELIVERY TICKETS FOR COMPOST AND FERTILIZERS FOR VERPICATION. ALL SOLS INPORTED ONTO THE SITE FOR ANY PURPOSE SUCH AS RADNA INON PDYNSINE FULL, FULL OR FOR ANY GENERAL PURPOSE MU ETSTED FOR PURVIS UNABLITY FROGT OF PULPENETI. ALL INFORTS HALL BE NON DETRIMENTAL TO FLANT INTERAL AND SOLS ANALYSIS USWITTED TO THE LANDSCAPE ACCHIECT FOR HEAVEN AND APPROVAL ROVIDE 1 TEST PER 500 CY OF MATERIAL.

SOLLIS TO BE AVENDED. AT THE RATE INDICATED BY THE SOL USIS: TO BRING THE SOLL ORGANIC MATTER CONTENT TO A MIN BY DRY MESSITI, AND A MINUM OF 2" OF QUALITY RECYCLED POST, ON ALL PLANTING AFEAS. 4. ALL PLANTERS IN AREAS WINCH HAVE BEEN COMPACTED, SUCH AS ADJACENT TO BULDINGS AND IN PARKING LOTS SHALL BE CRICKS RIPPED TO THE FOLLOWING DEPTHS FRANTERS USES THAN THREE FEET WORD SHALL HAVE COMPACTION RELIEVED TO A MINIMAN DEPTHOT INFERTING FOR HAVE COMPACTION RELIEVED TO A MINIMAN DEPTHOT WEEK WING COMPACTION BELIEVED TO A MINIMAN DEPTHOT WEEK SUBGRADE PLANTERS WORE THAN TO WIDE SHALL HAVE COMPACTION SUBGRADE PLANTERS WORE THAN TO WIDE SHALL HAVE COMPACTION SUBGRADE PLANTERS WORE THAN TO WIDE SHALL HAVE COMPACTION RELIEVED TO A MINIMAN DEPTHOT OF TEALOWS DEPTHOT FOR COMPACTION RELIEVED TO A MINIMAN DEPTHOT OF TEALOWS DEPENDENT.

ROTECTED AFTER DECOMPACTION TOR SHALL PERFORM A PERCOLATION TEST AT THE

SOL FOR ROOFTOP PLANTERS SHALL BE PER SPECIFICATIONS. SHOULD FUTU PER THE MX (

DEPARTMENT OF PLANS THE APPROVED PLANS CERTIFICATE OF COMPLETION CONTAINING THE F MENTS SHALL BE SUBMITTED TO CITY UPON COMPLE

UN: ROJECT INFORMATION SHEET THAT CONTAINS -DATE -PROJECT NAME PROJECT NAME
 PROJECT NAME
 PROJECT ADDRESS
 PROJECT ADDRESS
 PROFERST OWNER NAME
 TELEPHONE AND MAILING ADDRESS

CERTIFICATION BY EITHER THE SIGNER OF THE LANDSCAPE DESIGN

WHERE SIGNIFICANT CHANGES ARE MADE IN THE FELD DURY CONSTRUCTION "AS BUILTY OR RECORD DRAWINGS SHALL BE INCLUDED. -A COPY OF THE IRRIGATION PLAN OR RECORD DRAY BE PLACES WITH THE IRRIGATION CONTROLLER.

IRRGATION SCHEDULING PARAVETERS USED TO SET THE CONTROLLER UNDSCAPE AND IRRGATION MAINTENANCE SCHEDULE IRRGATION AUDIT REPORT. SOLL AVALYSS, # NO. SUBMITTED WITH LANDSCAPE DOCUMENTATION PACKAGE

12222 PERENNIALS BOTANCAL / 1000 1000 2.2. YUC ROS WNE/ESPALIES BOTANCAL / CODE Clematia arms CLE ASM

PLANT SCHEDULE

CODE

ACA FOD ARB MUL

ALC PU

SES AU2

BOTANCAL /

Soutalous gra

TREES

0

(•) \odot


3

3

13000

0 1000

1253



1			
		_	
DOMMON NAME	CONT	SPACING	
rifola / Pearl Acacia	347 box	Per plan	э
rina" Arbutus Mill-Trunk	36° kas	Per plan	3
acrophylus J Yee Pine	15 g.M.	Per plan	2
Hybrid Poplar RCED AND SUPPLIED BY INTRAZYX ENVIRONMENTAL. VLTANTS	4' fall bare root pole	Per plan	524
COMMON NAME	\$12E	SPACING	DIX
Fan Albe	6 gal	45° D G.	5
densifora "Howard McMrn" / Howard McMnn Manzanita	5 gal	45°0 G	3
inus horizontalis / Cermel Croeper	1 gal.	35°0 C.	
ng John' / Long John Grevilea	5 g M	45°0 C	3
x "Safari Goldstrike" / Yallow Conebush	Sgel	45°O.C.	28
COMMON NAME	SIZE	SPACING	OTY
its "Bionde Ambridan" / Bioride Ambridan Blue Grama	1 pul.	10°C.	1,707
/ Atlas Fescue	1 gal	24.00	32
nalis Auturen Moor Grass	1 gul.	24'00	28
Purple Needle Gritte	Pugs	24'00	5.331
COMMON NAME	SIZE	SPACING	OTY
zi / Statice	t çal	36.00	80
COMMON MAME	5(ZE	SPACING	
a "Nova" / Nova Fortal Agrie	5 gat.	45' O G	9
iana / Octopus Agiva	5 p.d.	45°OC	11
iougalii / False Ageve	t gal	24 O.C.	27
/ Beaked Yucca	5 gal.	45°O.C	23
COMMON NAME	SIZE	SPACING	OTY
ndii / Evergreen Clematis	1 gal.	36°0.C	95



515 South Flower Street Suite 3700 Los Angeles, CA 80071 T 213 617 1901 F 213 617 0047 www.zgf.com

Consultants CIVIL, ELECTRICAL, LIGHTING ARUP S00 Wishire Bivd., 19th Picor Los Angeles, CA 80017 T 310-578-4400

LANDSCAPE ARCHITECT ATLAS LAB 2523 J Street, Sulle 201 Sacramerto, CA 95816 T 916-290-9366

SURVEY, PERMIT EXPEDITIN PSOMAS 555 Flower Street, Suite 4300 Los Angeles, CA 90071 T 213-223-1400

12450 MILLENNIUM SURFACE PARKING LOT

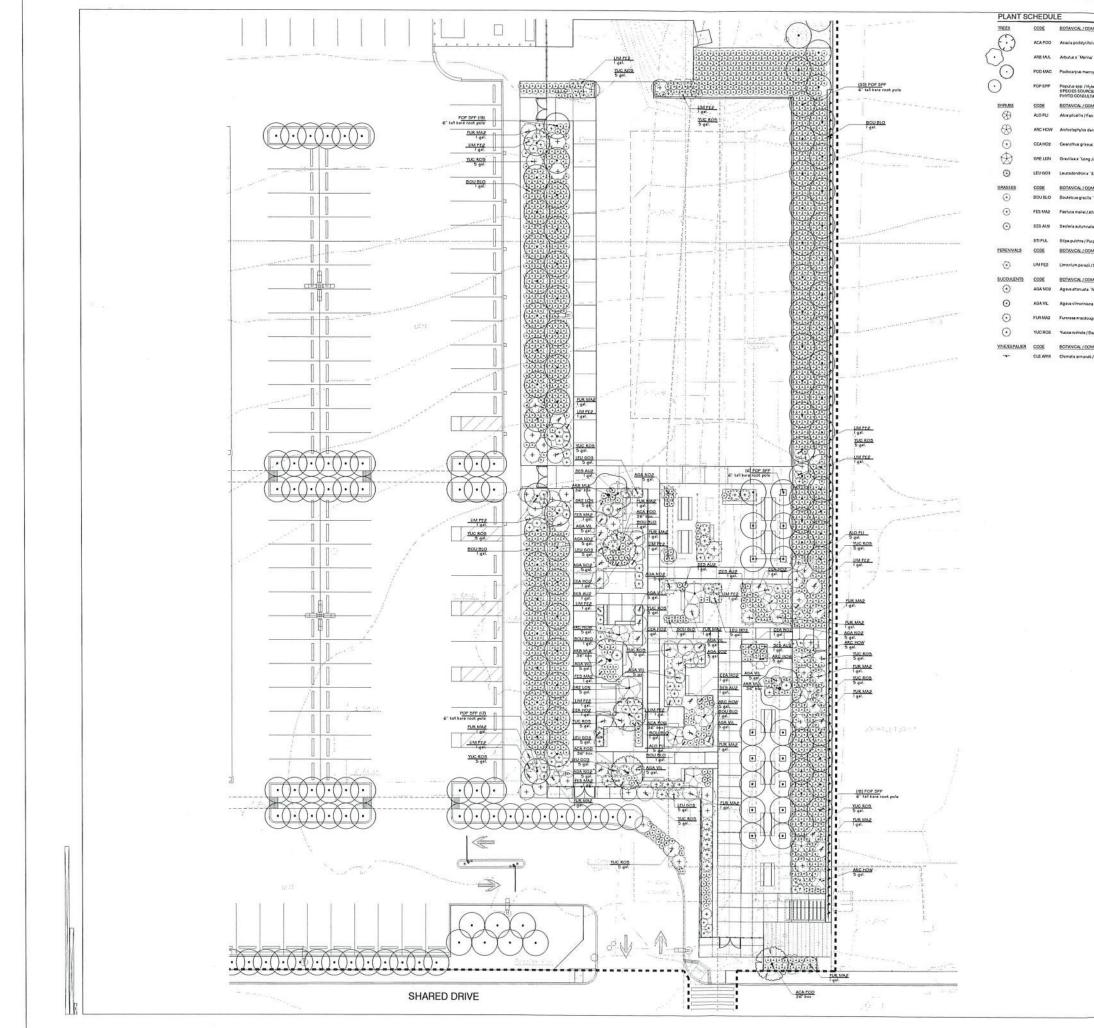
Drawing Title PLANTING PLAN

Dute December 2, 2020 1074 121328 Drawn By EW Checked By EP

Drawing Na



 \bigotimes SCALE 1'=20'



ANON NAME	CONT	SPACING		
a / Pearl Acadia	36° box	Perplan	3	
/ Arbunus Multi-Trunk	36° box	Fer plan	3	
ophytius / Yaw Pine	15 gal.	Per plan	2	
orid Poplar ED AND SUPPLIED BY INTRINZYX ENVIRONMENTAL, ANTS	6' tali bare root pole	Per plan	524	
ANON NAME	<u>8/2E</u>	SPACING	OTY	
Abe	5 g#.	48"0.0	2	
rations "Howard McMrn" /Howard McMnn Manzanita	6 g.ul.	45'0.0	3	
horizortalia / Cartral Creapar	1 gal	36°0.C	6	
John" / Long John Gravillea	5 gul	45°O.C	3	
Safari Goldstrile" (Yellow Conebush	5 g.N.	48.0.0	28	
MADN NAME	5 CZE	SPACING	OTY	
"Blonde Ambrion" / Blonde Ambrion Blue Grama	1 gal	18° O.C.	1.707	
fes Fescue	1 gal	24.00	92	
s / Autumn Moor Grass	1 gel	24.0.0	28	
ple Needle Grans	Pupi	24"O.C.	5.331	
MADN NAME	S-ZE	SPACING	OTY	
Statice	1 gal	30°0¢	80	
MON NAME	SIZE	SPACING.	OTY	
Nova" / Nova Foxfail Ageve	5 gal	48'0 0.	9	
/ Octopus Ageve	5 gal	41.00	11	
onli / False Agava	1 gal	24°O.C.	27	
asked Yucca	5 pal.	45° O.C.	23	
MON NAME	5/ZE	SPACING	OTY	
/Evergreen Cherratia	t gal	30°0.C.	95	



FORTLAND SEATTLE LOS ANGELES BASIEN DICH DC NEW YORK YANCOUVER BC

515 South Flower Street Sulte 3760 Los Angeles, CA 90071 T 213 617 1901 F 213 617 0047 www.zgl.com

Consultants CMIL, ELECTRICAL, LIGHTING ARUP 900 Wilshire Bivd., 19th Floor Los Angeles, CA 90017 T 310-578-4400

LANDSCAPE ARCHITECT ATLAS LAB 2523 J Steet, Suite 201 Sacramerto, CA 95616 T 916-290-9366

SURVEY, PERMIT EXPEDITING PSOMAS 555 Flower Street, Suite 4300 Los Angeles, CA 90071 T 213-223-1400


12450 MILLENNIUM SURFACE PARKING LOT

Drawing Title PLANTING PLAN

Dele Job 16 Drawn By Checked By December 2, 2020 121318 ew. EP Durigita



 \bigotimes SCALE 1'=10'



	7GF
	ENVER OUNTIL FRASCA ARCHITECTS LLP
	SEATTLE LOS ANGRES WASHINGTON DC
	NEW YORK VINCOUVER BC 515 South Flower Street Suite 3700
	Los Angeles, CA 90071 T 213 617 1901 F 213 617 0047
	www.zgf.com
	CML, ELECTRICAL, LIGHTING ARUP
	900 Wilshire Blvd., 19th Floor Los Argeles, CA 90017 T 310-578-4400
	LANDSCAPE ARCHITECT ATLAS LAB
	ATLAS LAB 2523 J Street, Suite 201 Sacramento, CA 65816 T 916-250-9366
	SURVEY, PERMIT EXPEDITING PSOMAS 555 Flower Street, Suite 4300
	555 Flower Street, Suite 4300 Los Angeles, CA 90071 T 213-223-1400
	Protos
	12450
	MILLENNIUM SURFACE PARKING
	LOT
	DETAILS
BOATE OF CONCRETE CURB PLANTING BED	
sco	Date December 2 2020 Juli Na L23210 Drawt By Byv
sed (2)	Chevist By EP
	Davigta
	LS3.1
EABLE PAVER W/ AGGREGATE CAVITY FILLING	PLOT PLAN
PC0600.2	APPROVAL

SITE PHOTO EXHIBIT

12450 W. Millennium

Index Map



Site Photos



Photo 1. Northwesterly view of the Project Site and the existing IMAX building (left) from the southerly corner of the Site.



Photo 2. Northerly view of the Project Site from the southerly corner of the Site.



Photo 3. Northeasterly view of the Project from the southerly corner of the Site.



Photo 4. Northerly view of the Project Site and surrounding residential and office uses from the southeasterly boundary of the Site.



Photo 5. Northerly view of the Project Site from the easterly corner of the Site.



Photo 6. Southwesterly view of the Project Site and the abutting IMAX building taken from the easterly corner of the Site.



Photo 7. Southwesterly view of the Project Site and the abutting IMAX building from the northwesterly boundary of the Site.



Photo 8. Westerly view of the Project Site and surrounding residential uses from the northwesterly boundary of the Site.



Photo 9. Southwesterly view of the Project Site and adjacent Spruce Goose Hangar currently used for office land uses.



Photo 10. Southerly view of the Project Site and surrounding land uses from the northerly corner of the Site.



Photo 11. Westerly view of the abutting public right-of-way and existing driveway to the Project Site.




Photo 12. Westerly view of the abutting right-of-way on Shared Drive located south of the Project Site and surrounding uses.



Photo 13. Southerly view of the nearby residential uses from Shared Drive.



Photo 14. Southeasterly view of the public right-of-way on Westlawn Avenue and the nearby residential uses.




Photo 15. Northwesterly view of the public right-of-way on Westlawn Avenue.



Photo 16. Easterly view of the abutting public right-of-way on Shared Drive and adjacent Spruce Goose Hangar (right) currently used for office land uses.



Photo 17. Easterly view of the abutting public right-of-way on Shared Drive and existing driveway to the Project Site (left).



Photo 18. Westerly view of the public right-of-way on Shared Drive and portion of the abutting Spruce Goose hangar (right) and abutting temporary mobile buildings (left).



Photo 19. Northwesterly view of the public right-of-way on Campus Center Drive and nearby office uses.



Photo 20. Southeasterly view of the public right-of-way on Campus Center Drive.